# VectorMap - A new resource for online mapping of mosquito, tick and sand fly species distribution data

#### Desmond Foley, Richard Wilkerson and Leopoldo Rueda

Division of Entomology, Walter Reed Army Institute of Research, 503 Robert Grant Avenue, Silver Spring MD 20910 USA. WRBU, Smithsonian Institution, Washington DC USA











 A database of geo-referenced vector surveillance data, to increase understanding of the biogeography and ecology of vectors, and the distribution of vector-borne diseases

## VectorMap.org

#### Attributes

- Includes all species: a biodiversity and vector-borne disease assessment tool
- Museum based: emphasis on records backed by reliably identified voucher specimens
- Geocoordinates: standardized terminology and methodology
- Data use: freely available, full attribution of records

#### **2009** MosquitoMap (ArcGIS 9.2 – 10)

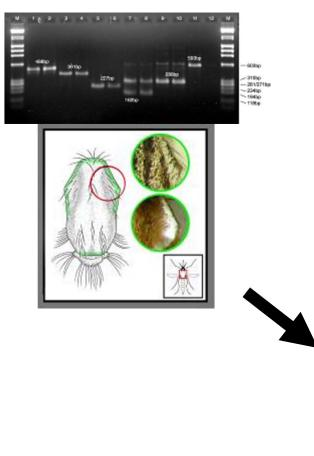


- Mosquito, tick and sand fly point data (~280k records)
- Vector distribution models
- Disease and host layers
- Host, parasite and ecology data

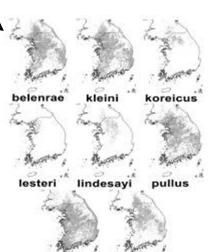
# data

#### Taxonomic Point occurrence Environmental data

# data





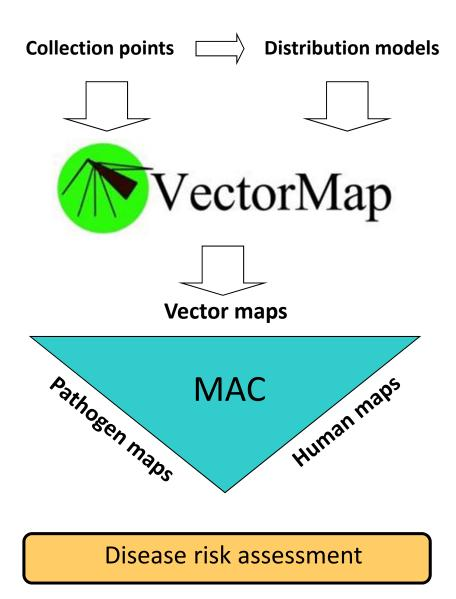


sinensis sineroides



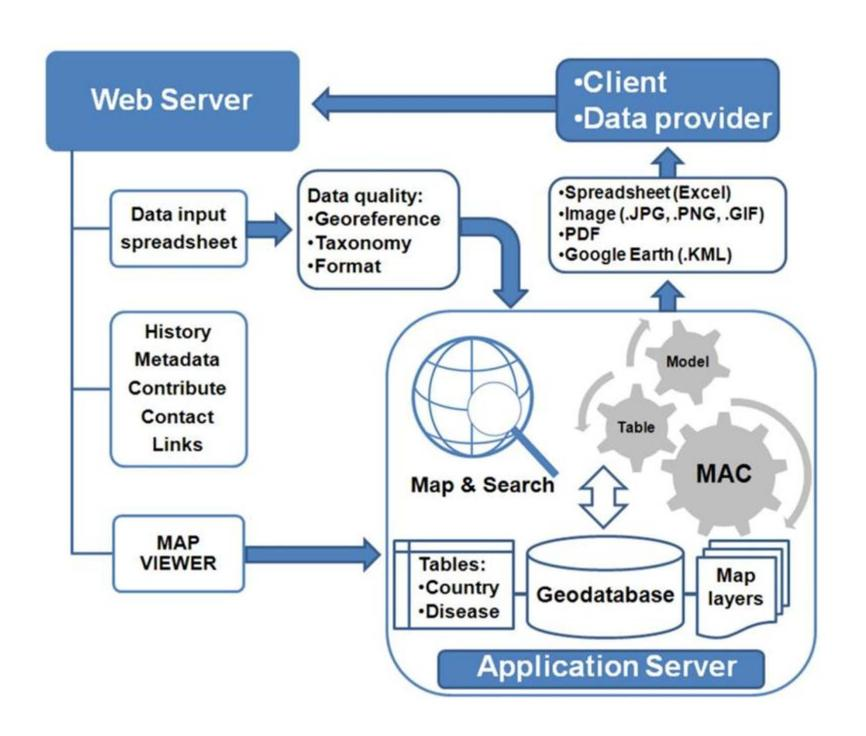
Mosquito Distribution Models

#### Workflow of VectorMap



#### **VectorMap point data Spatial Temporal** e.g. 'One-off' e.g. routine weekly data data Host/Reservoir **Vector MosquitoMap HostMap VectorSurv TickMap** SandflyMap MiteMap

Figure 4. Page 4 of 7



- "Alaska, off the coast of California"
- "possibly central Chile"
- "between Los Angeles and San Francisco"
- "Mexico to Argentina"
- "Location 201"
- "Bob Jones' yard"
- "Coast"
- "Bridge E of Lodge"
- "near Sand dunes"
- "Ranch"
- "National Park"
- "Pacific Ocean somewhere toward Australia" Mississippi river

#### FORUM

#### Importance of the "What," "When," and "Where" of Mosquito Collection Events

DESMOND H. FOLEY, RICHARD C. WILKERSON, AND LEOPOLDO M. RUEDA

Division of Entomology, Walter Reed Army Institute of Research, 503 Robert Grant Ave., Silver Spring, MD 20910

J. Med. Entomol. 46(4): 717-722 (2009)

#### Mmap Data schema follows Darwin Core Standards with the addition of fields specific for mosquitoes, e.g. parasite data, larval habitats, behavior

(--The Darwin Core is a specification of data concepts and structure intended to support the retrieval and integration of primary data that documents the occurrence of organisms in space and time and the occurrence of organisms in biological collections)

# Schema

**SubmitterOrganization** 

SubmitterWebSite

SubmitterPerson

**SubmitterEmail** 

**SubmitterAddress** 

**DateLastModified** 

Collector

InstitutionCode

CollectionCode

CatalogNumber

GlobalUniqueIdentifier

GenBankNumber

BasisOfRecord

Source

RelatedInformation

InformationWithheld

Kingdom

**Phylum** 

Class

Order

**Family** 

Genus

SubGenus

**Species** 

ScientificName

AuthorYearOfScientificName

IdentifiedBy

DateIdentified

**IdentificationMethod** 

**EarliestDateCollected** 

**LatestDateCollected** 

VerbatimDateOfCollection

**TimeOfCapture** 

**Country** 

**StateProvince** 

County

Locality

DecimalLongitude

**DecimalLatitude** 

GeodeticDatum

VerbatimLongitude

VerbatimLatitude

**VerbatimCoordinates** 

VerbatimCoordinateSystem

CoordinateUncertaintyInMeters

GeoreferenceProtocol

GeoreferenceSources

GeoreferenceRemarks

IndividualCount

Sex

LifeStage

Remarks

CollectionMethod

CollectingEffortInHours

LarvalHabitatType

LarvalHabitatCondition

DistanceToHouseInMeters

DegreeOfShade

**VerbatimElevation** 

AssociatedParasite

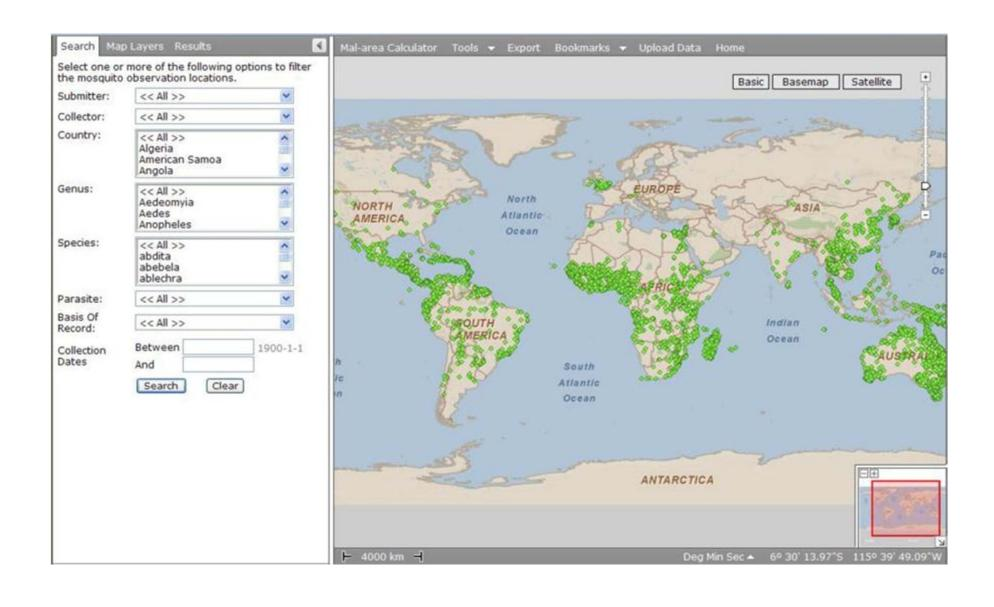
LifeStageOfParasite

IdentificationMethodForParasite

NumberOfMosquitoesTestedForParasite

RemarksAboutParasite

#### MosquitoMap Search Page and Base Map



#### **USER SCENARIOS**

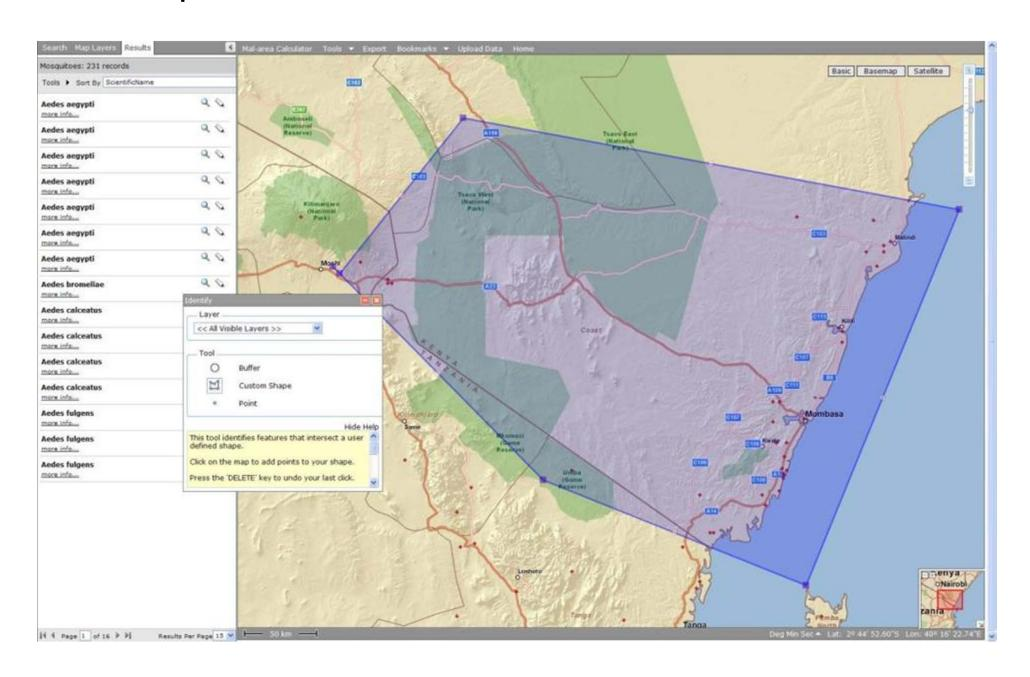
#### Point and distribution models:

- What species have been collected in an AOI
- Where has a certain species been collected
- Where is a certain species expected
- Where is rich in species
- How to contribute collection records
- How to download data

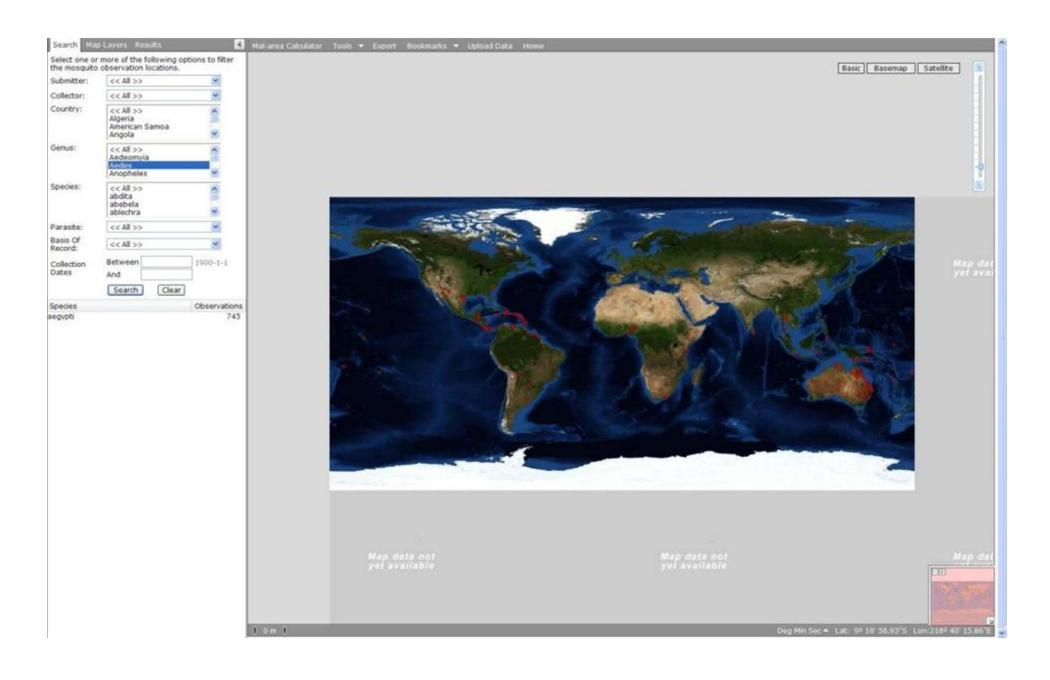
#### Mal-area Calculator:

- Compare AOI for relative risk of VBD
- Compare AOI for distribution of hazard
- Compare sites for Human settlement

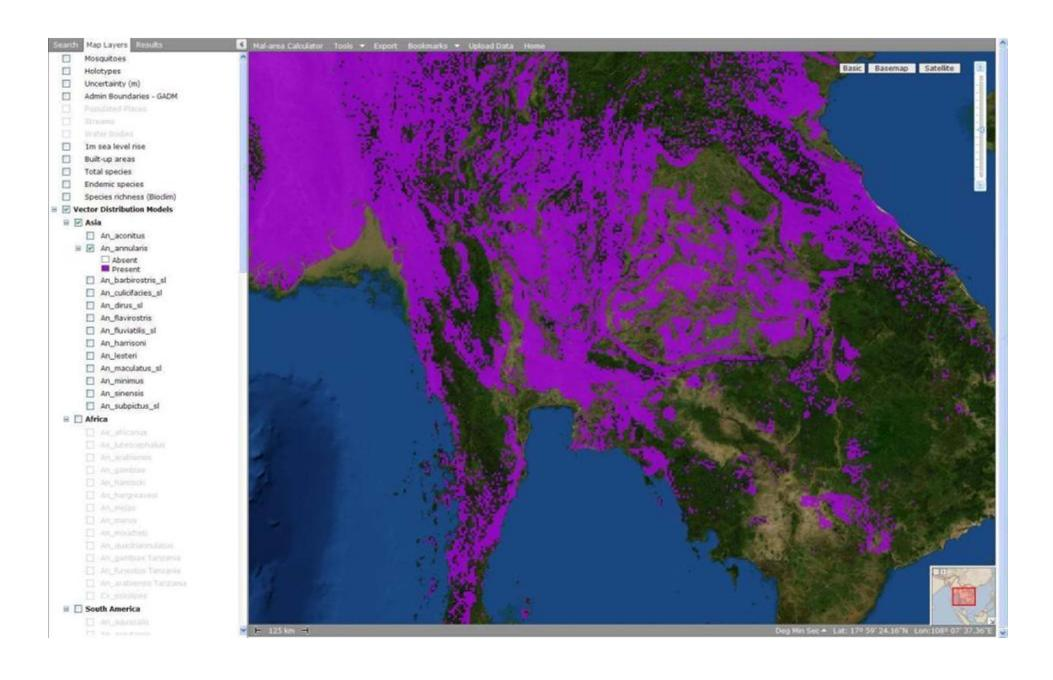
#### What species have been collected in an AOI



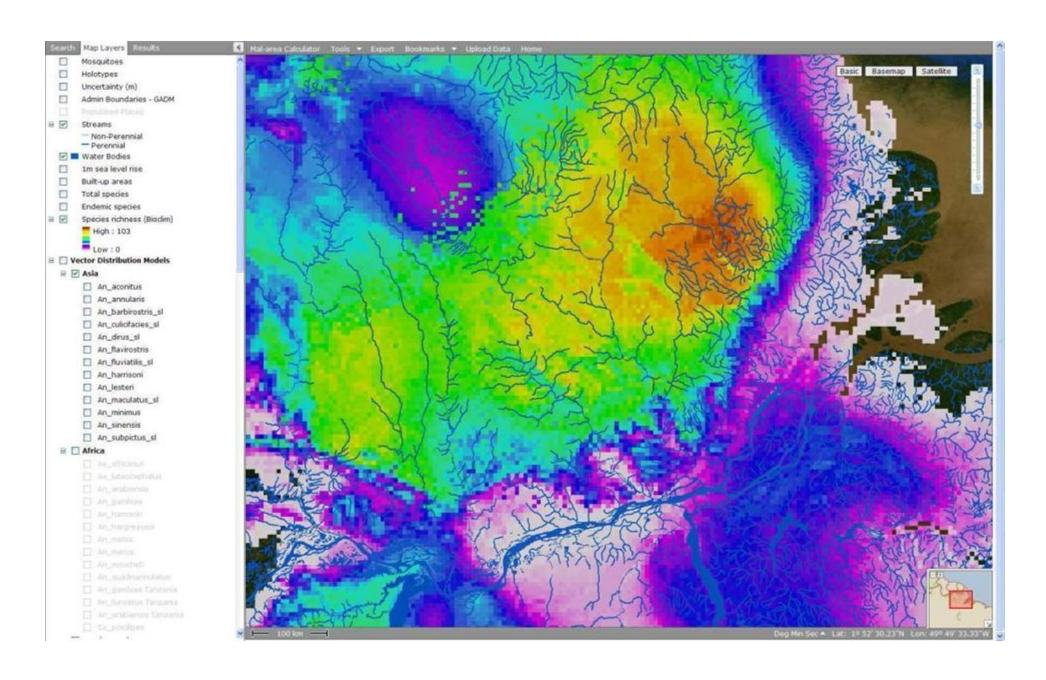
#### Where has a certain species been collected



#### Where is a certain species expected

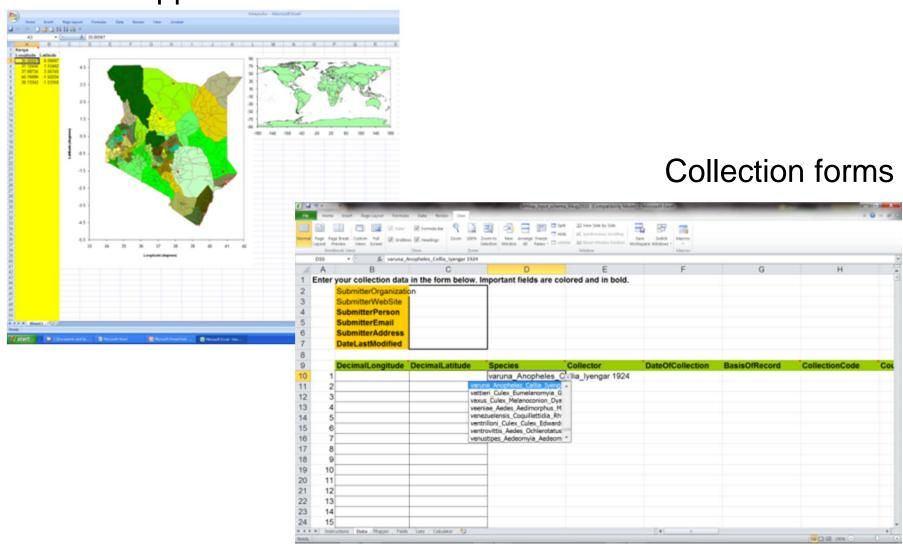


#### Where is rich in species



#### How to contribute collection records

#### **Excel Mapper**



#### How to download data

#### **Excel**

<b>\rightarrow</b>	A	В	C	D	E		F	G	Н		J	K
1	ScientificNam Id		SubmitterOrg	SubmitterWe	Submitte	rPer	SubmitterEm	SubmitterAdo	DateLastMod	Collector	InstitutionCo	CollectionCo
2	Anopheles al	12	Walter Reed	http://www.wr	Foley DH	and	foleydes@si.	Walter Reed	5/1/08 0:00	WRBU collect	USNM	BHZ 424
3	Anopheles al	20	Walter Reed	http://www.wr	Foley DH	and	foleydes@si.	Walter Reed	5/1/08 0:00	WRBU collect	USNM	BHZ 434
4	Anopheles al	22	Walter Reed	http://www.wr	Foley DH	and	foleydes@si.	Walter Reed	5/1/08 0:00	WRBU collect	USNM	BHZ 435
5	Anopheles al	25	Walter Reed	http://www.wr	Foley DH	and	foleydes@si.	Walter Reed	5/1/08 0:00	WRBU collect	USNM	BHZ 436
6	Anopheles al	39	Walter Reed	http://www.wr	Foley DH	and	foleydes@si.	Walter Reed	5/1/08 0:00	WRBU collect	USNM	BHZ 391
7	Anopheles al	45	Walter Reed	http://www.wr	Foley DH	and	foleydes@si.	Walter Reed	5/1/08 0:00	WRBU collect	USNM	BHZ 393
8	Anopheles al	53	Walter Reed	http://www.wr	Foley DH	and	foleydes@si.	Walter Reed	5/1/08 0:00	WRBU collect	USNM	BHZ 446
9	Anopheles al	69	Walter Reed	http://www.wr	Foley DH	and	foleydes@si.	Walter Reed	5/1/08 0:00	WRBU collect	USNM	BHZ 297
LO	Anopheles al	73	Walter Reed	http://www.wr	Foley DH	and	foleydes@si.	Walter Reed	5/1/08 0:00	WRBU collect	USNM	BHZ 395
1	Anopheles al	75	Walter Reed	http://www.wr	Foley DH	and	foleydes@si.	Walter Reed	5/1/08 0:00	WRBU collect	USNM	BHZ 396
2	Anopheles al	77	Walter Reed	http://www.wr	Foley DH	and	foleydes@si.	Walter Reed	5/1/08 0:00	WRBU collect	USNM	BHZ 399
3	Anopheles al	78	Walter Reed	http://www.wr	Foley DH	and	foleydes@si.	Walter Reed	5/1/08 0:00	WRBU collect	USNM	BHZ 400
4	Anopheles al	82	Walter Reed	http://www.wr	Foley DH	and	foleydes@si.	Walter Reed	5/1/08 0:00	WRBU collect	USNM	BHZ 81
5	Anopheles al	84	Walter Reed	http://www.wr	Foley DH	and	foleydes@si.	Walter Reed	5/1/08 0:00	WRBU collect	USNM	BHZ 352
6	Anopheles al	123	Walter Reed	http://www.wr	Foley DH	and	foleydes@si.	Walter Reed	5/1/08 0:00	WRBU collect	USNM	BHZ 450
7	Anopheles al	129	Walter Reed	http://www.wr	Foley DH	and	foleydes@si.	Walter Reed	5/1/08 0:00	WRBU collect	USNM	BHZ 463
8	Anopheles al	186	Walter Reed	http://www.wr	Foley DH	and	foleydes@si.	Walter Reed	5/1/08 0:00	WRBU collect	USNM	BHZ 459
9	Anopheles al	219	Walter Reed	http://www.wr	Foley DH	and	foleydes@si.	Walter Reed	5/1/08 0:00	WRBU collect	USNM	BHZ 302
0	Anopheles al	223	Walter Reed	http://www.wr	Foley DH	and	foleydes@si.	Walter Reed	5/1/08 0:00	WRBU collect	USNM	BHZ 303
21	Anopheles al	225	Walter Reed	http://www.wr	Foley DH	and	foleydes@si.	Walter Reed	5/1/08 0:00	WRBU collect	USNM	BHZ 37
22	Anopheles al	237	Walter Reed	http://www.wr	Foley DH	and	foleydes@si.	Walter Reed	5/1/08 0:00	WRBU collect	USNM	BHZ 367
23	Anopheles al	240	Walter Reed	http://www.wr	Foley DH	and	foleydes@si.	Walter Reed	5/1/08 0:00	WRBU collect	USNM	BHZ 372
4	Anopheles al	241	Walter Reed	http://www.wr	Foley DH	and	foleydes@si.	Walter Reed	5/1/08 0:00	WRBU collect	USNM	BHZ 374
25	Anopheles al	242	Walter Reed	http://www.wr	Foley DH	and	foleydes@si.	Walter Reed	5/1/08 0:00	WRBU collect	USNM	BHZ 375
6	Anopheles al	244	Walter Reed	http://www.wr	Foley DH	and	foleydes@si.	Walter Reed	5/1/08 0:00	WRBU collect	USNM	BHZ 376
7	Anopheles al	246	Walter Reed	http://www.wr	Foley DH	and	foleydes@si.	Walter Reed	5/1/08 0:00	WRBU collect	USNM	BHZ 377
8	Anopheles al	247	Walter Reed	http://www.wr	Foley DH	and	foleydes@si.	Walter Reed	5/1/08 0:00	WRBU collect	USNM	BHZ 384
9	Anopheles al	249	Walter Reed	http://www.wr	Foley DH	and	foleydes@si.	Walter Reed	5/1/08 0:00	WRBU collect	USNM	BHZ 408
30	Anonheles al	252	Walter Reed	http://www.us	Foley DH	and	folandacmel	Walter Reed	5/1/08 0:00	WRRIL collect	USNM	BHZ 411
											SNM	BHZ 412

#### Google Earth



#### **USER SCENARIOS**

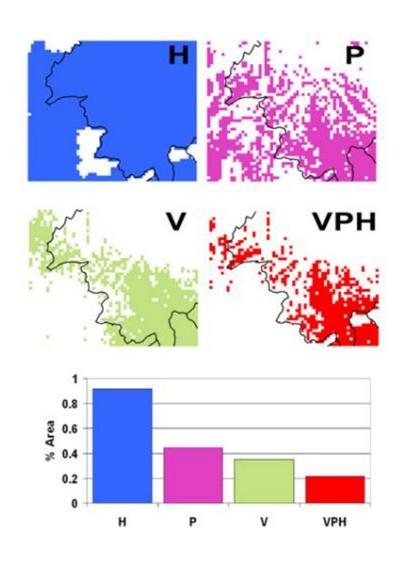
#### Point and distribution models:

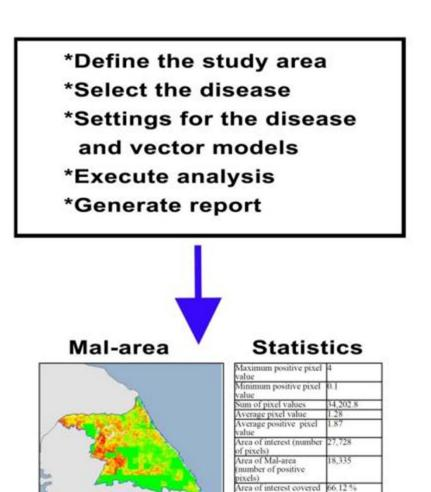
- What species have been collected in an AOI
- Where has a certain species been collected
- Where is a certain species expected
- Where is rich in species
- How to contribute collection records
- How to download data

#### Mal-area Calculator:

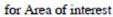
- Compare AOI for relative risk of VBD
- Compare AOI for distribution of hazard
- •Compare sites for Disease and Human settlement

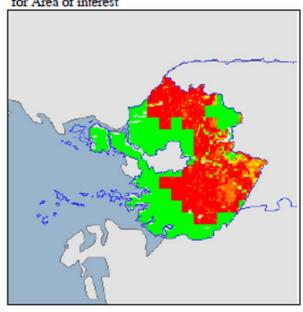
Mal-area Calculator – quantifying the Mal-area or area of cooccurrence (VPH) for Human (H), Parasite (P) and Vector (V)





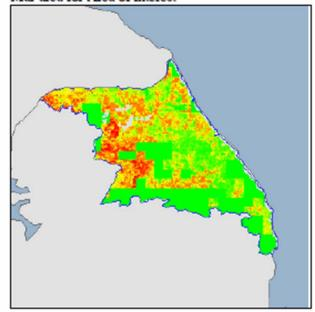
#### Compare AOI for relative risk of VBD Compare AOI for distribution of hazard





Maximum positive pixel value	1
Minimum positive pixel value	0.1
Sum of pixel values	6,946.4
Average pixel value	0.5
Average positive pixel value	0.91
Area of interest (number of pixels)	14,431
Area of Mal-area (number of positive pixels)	7,637
Area of interest covered by Mal-area	52.92 %

#### Mal-area for Area of interest



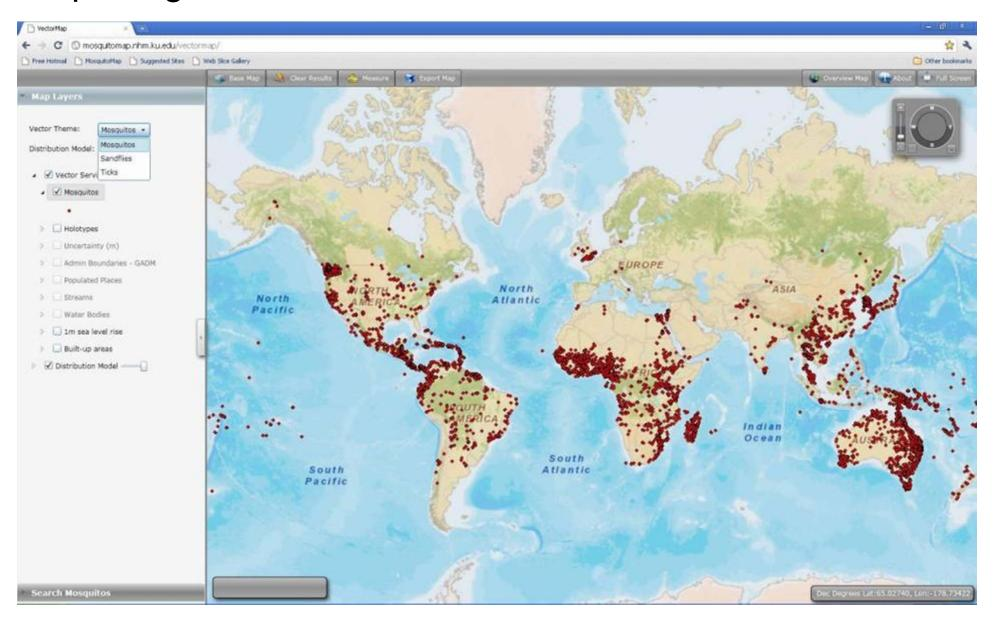
Maximum positive pixel value	4
Minimum positive pixel value	0.1
Sum of pixel values	34,202.8
Average pixel value	1.28
Average positive pixel value	1.87
Area of interest (number of pixels)	27,728
Area of Mal-area (number of positive pixels)	18,335
Area of interest covered by Mal-area	66.12 %

### http://www.vectormap.org/

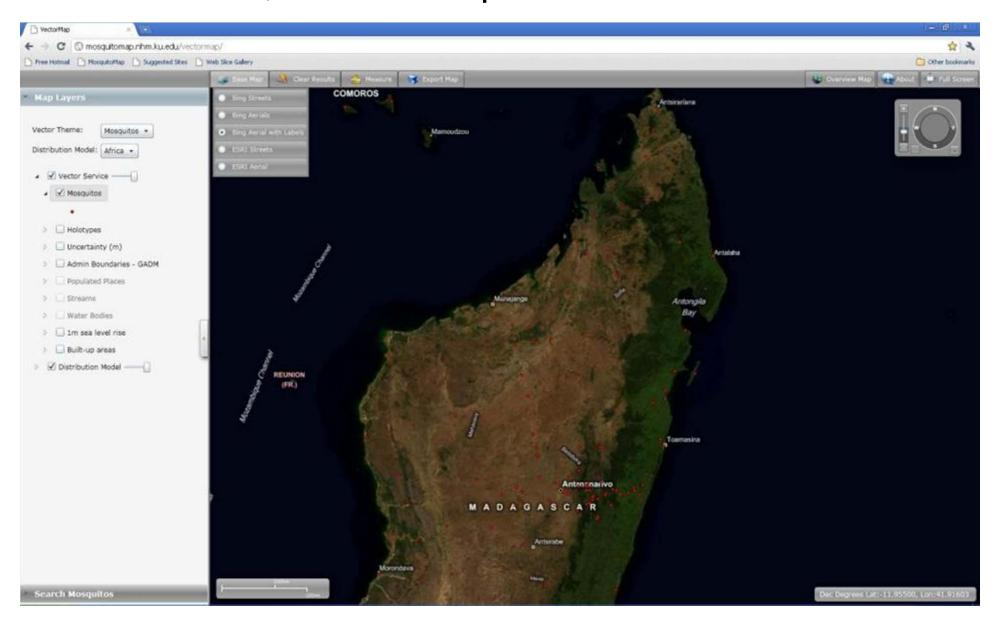


#### New viewer site requires Silverlight

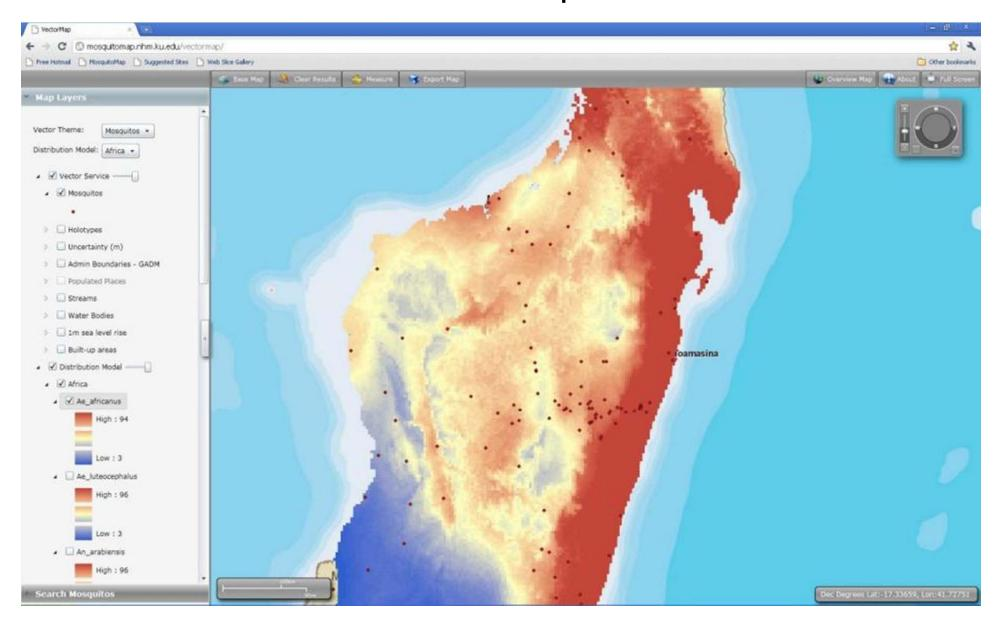
#### Opening screen



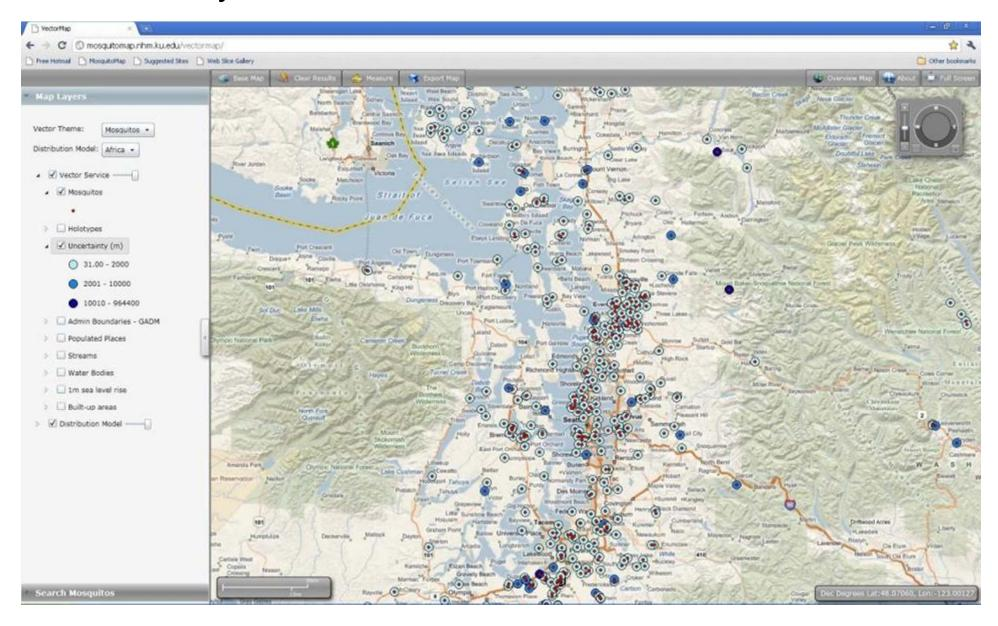
#### Zoom to AOI, different map choices



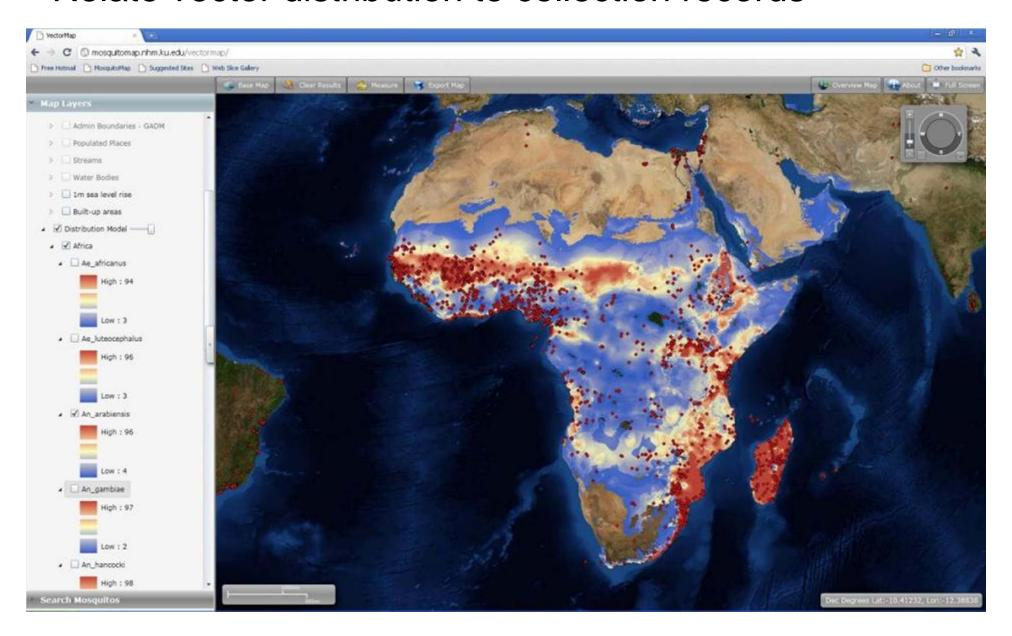
#### Distribution models for vector species



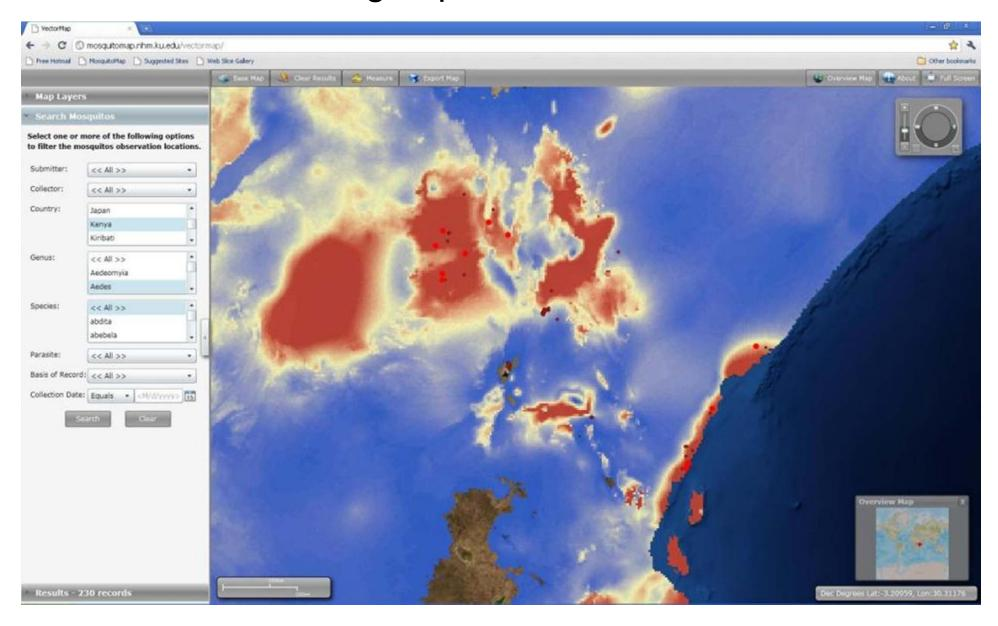
#### Uncertainty



#### Relate vector distribution to collection records



#### Text-based searching of point data

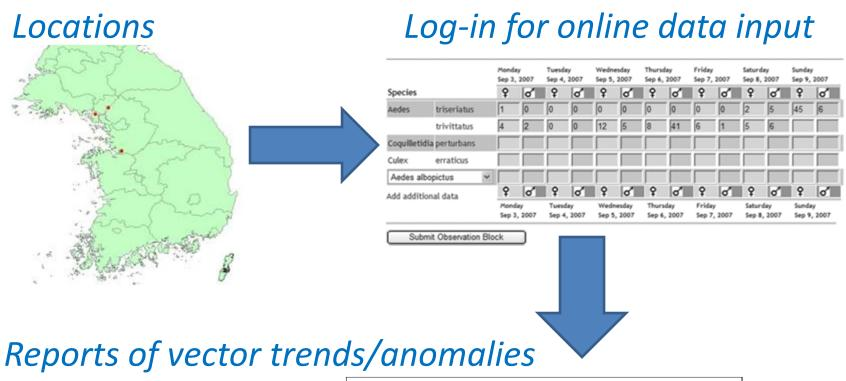


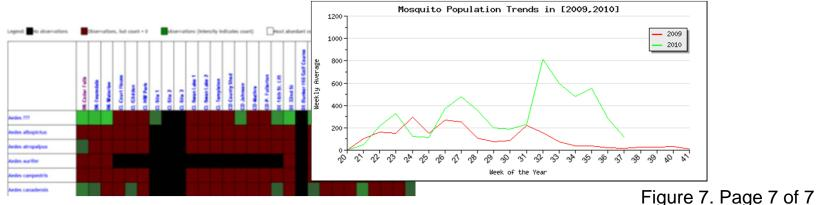
#### Details of search results for collection records



# In progress...

#### **VectorSurv – for long term providers of surveillance data**





#### **SUMMARY**

- VectorMap is an online database for georeferenced collection records, distribution models and disease models
- •Vmap = MMap + SFMap + TMap
- Vector data is fundamental for predictive surveillance models
- Future Host and Longitudinal surveillance data
- Online collection form and Excel Mapper



Know the vector, know the threat



Funding provided by the Global Emerging Infections
Surveillance and Response
System, a Division of the Armed Forces Health
Surveillance Center.

Thanks also to Jamie Christensen (WorldView Inc), Clara Witt (GEIS), Jason Richardson (WRAIR), collaborators of our GEIS project (Terry Klein, Heung Chul Kim, Assaf Anyamba, A. Townsend Peterson), WRBU staff, and data contributors worldwide.

The opinions or assertions contained herein are the private views of the author, and are not to be construed as official, or as reflecting true views of the Department of the Army or the Department of Defense