
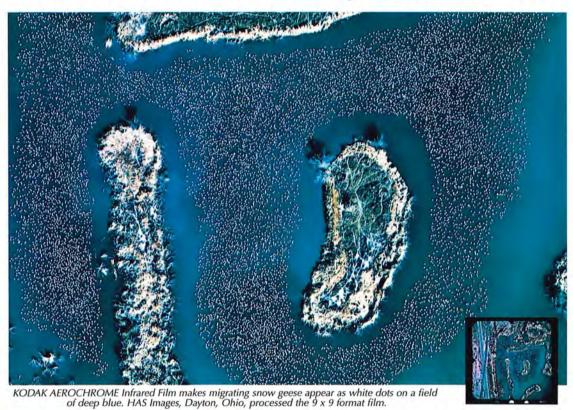


Highlights

INTERNATIONAL SOCIETY FOR PHOTOGRAMMETRY AND REMOTE SENSING INTERNATIONALE GESELLSCHAFT FÜR PHOTOGRAMMETRIE UND FERNERKUNDUNG SOCIÉTÉ INTERNATIONALE DE PHOTOGRAMMÉTRIE ET DE TÉLÉDÉTECTION



EVER BEEN ON A WILD GOOSE CHASE? KODAK FILM CAPTURES 45,000 AT A TIME.



It's a sight that draws onlookers from hundreds of miles. More than 45,000 snow geese descend on a marsh in central New Mexico. For over 50 years, the Bosque Del Apache National Wildlife Refuge has hosted migrating birds. And as the geese congregate, U.S. Fish and Wildlife Service biologists can monitor the birds and their habitat.

But they have to act quickly. The birds remain on the marsh only one hour past sunrise. To obtain an accurate count, officials chose color infrared film. Only then can each goose show up in sharp relief.

The U.S. Fish and Wildlife Service uses KODAK AEROCHROME Infrared Film. The unique spectral

sensitivity facilitates the census-taking. It deepens the blue of the water, so the myriad of geese appear as distinct white dots.

KODAK Aerial Film is also helping environmentalists in other ways. From forests to coastal areas, they're depending on us to reveal critical details. Because film provides more information per unit cost than any other imaging system.

Whatever your wild goose chase, you can count on Kodak. Just call 716-253-1855, fax 716-253-0705 or e-mail aerial@kodak.com. Or write Eastman Kodak Company, Aerial Systems, Rochester, NY 14653-7128.



Aerial Systems

ISPRS

Highlights

INTERNATIONAL SOCIETY FOR PHOTOGRAMMETRY AND REMOTE SENSING
INTERNATIONALE GESELLSCHAFT FÜR PHOTOGRAMMETRIE UND FERNERKUNDUNG
SOCIETÉ INTERNATIONALE DE PHOTOGRAMMETRIE ET DE TÉ EDETECTION

VOL. 2, № 3, JULY 1997

http://www.geod.ethz.ch/isprs

ISSN 0717-2931

ORDINARY MEMBERS (99) *** Albania - Albania - Albania - Society of Geodesy, Cartography and Photogrammetry * Algeria - Institut National de Cartographie * Argentina - Argentine Association for Photogrammetry and Related Sciences (AAFyCA) * Australia - Remote Sensing and Photogrammetry Association of Australasia Ltd. * Austria - Österreichische Gesellschaft für Vermessung und Geoinformation * Azerbafjan - National Committee for Photogrammetry, Remote Sensing & Geoinformatics * Belarus - Ministry of Architecture and Construction - Belgium - Société Belge de Photogrammétrie, de Télédétection et de Cartographie - Bolivia - Instituto Geográfico Militar y de Catastro Nacional · Botswana Department of Surveys and Mapping - Brazil - Sociedade Brasileira de Cartografia (SBC) · Brunei Darussalam - Survey Department Ministry of Development *Bulgaria - Union of Surveyors and Land Managers in Bulgaria *Burkina Faso - Institut Géographique du Burkina (IGB) * Canada - Canadian Institute of Geomatics (CIG) * Chile - Sociedad Chilena de Fotogrametría y Percepción Remota * China - Chinese Society of Geodesy, Photogrammetry and Cartography * China-Taipei - Chinese Taipei Society of Photogrammetry and Remote Sensing • Colombia • Sociedad Colombiana de Percepción Remota y Sistemas de Información Geográfica • Congo, Popular Republic - Direction of Cadaster and Topography • Côte d'Ivoire • Comité National de Télédétection et d'Informations Géographique (CNTIG) • Croatia • Croatian Geodetic Society, Section for Photogrammetry and Remote Sensing • Cuba - Instituto Cubano de Geodesia y Cartografía • Cyprus - Cyprus Photogrammetric & Cartographic Association • Czech Republic -Society for Photogrammetry and Remote Sensing • Denmark • Danish Society for Photogrammetry and Surveying • Egypt • Egyptian Committee of Surveying and Mapping • Eritrea Mapping and Remote Sensing Centre • Ethiopia • Ethiopia • Authority • Finland • Finnish Society of Photogrammetry and Remote Sensing • France • Societé Française de Photogrammetrie et Télédétection (SFPT) • Germany • Deutsche Gesellschaft für Photogrammetrie und Fernerkundung e. V. • Ghana • Ghana Survey Department • Greece • Hellenic Society for Photogrammetry and Remote Sensing • Hong Kong - Hong Kong Institute of Surveyors • Hungary • Hungarian Society for Surveying, Mapping and Remote Sensing - India - Indian Society of Remote Sensing (ISRS) - Indonesia - Indonesian Association of Surveyors (ISI) - Iran - National Cartographic Centre (NCC) - Iraq - State Commission on Survey • Ireland - Irish Society of Surveying, Photogrammetry and Remote Sensing • Israel - The Israeli Society of Photogrammetry and Remote Sensing (ILSPRS) · Italy - Societa Italiana di Fotogrammetria e Topografia (SIFET) · Japan - Japan Society of Photogrammetry and Remote Sensing • Jordan - Royal tional Committee for Photogrammetry and Remote Sensing • Korea Jordanian Geographic Center (RJGC) - Kenya - The Kenya Naphy (KSGPC) • Kuwait - Directorate of Survey Department, - Korean Society of Geodesy, Photogrammetry and Cartogra-& Photogrammetry . Lebanon - National Center for Remote Kuwait Municipality • Latvia - Latvian Society of Geodesy · Lithuania - The Lithuanian Committee for Photogram-Sensing • Libya - Surveying Department of Libya metry and Remote Sensing • Madagascar - Association de Photogrammetrie et Télédétection • Malawi -Office of the President and The Department of Surveys, Cabinet - Malaysia - Directorate of National Mapping, Department of Survey and Mapping · Mexico - Sociedad Mexicana de Fotogrametría, desia, A. C. (SMFFG) Fotointerpretación y Geo-(SMFFG) · Mongolia - Mongolian National Society for Photogrammetry and Remote Sensing . Morocco -L'Administration de la Conservation Foncière du Cadastre et de la Cartographie (ACFCC) · Myanma - Myanma Survey Department + Namibia - Division of Surveying and Mapng, Ministry of Lands, Resettlement & Rehabilitation Nepal - Nepal Remote Sensing and Photogrammetric Society · Netherlands - Netherlands So ciety for Earth Observation and Geo-Informatics - New Zealand - Department of Survey and Land Information • Nigeria - Nigerian Society for Photogrammetry and Remote Sensing · Norway - The Norwegian Association for Cartography, Geodesy, Hydrography and Photogrammetry · Pakistan -Aerofotografía • Philippines - Philippine Society of Pho-Survey of Pakistan • Perû - Dirección General de mmetry & Remote Sensing (PSPRS) • Poland - Polish Society for Photogrammetry and Remote Sensing (PTFiT) · Portugal - Associacao Portuguesa de Fotogrammetria e Deteccao Remote · Qatar - Centre for Geographic Information Systems · Romania - Romanian Society for Photogrammetry and Remote Sensing (SRFT) · Russian Federation - National Committee of Russia · Saudi Arabia - Military Survey Department · Slovakia -Slovak Society for Photogrammetry and Remote Sensing • Slovenia -Ministry for Environment Protection and Regional Planning - South Africa - The South African Photogrammetry and Geo-Information Society (SAPGIS) - Spain - Spanish Society of Cartography, Photogrammetry and Remote Sensing • Sri Lanka • Survey Department of Sri Lanka • Sudan • Sudan Society of Photogrammetry • Suriname • Central Bureau for Aerial Mapping • Sweden - The Swedish Society for Photogrammetry and Remote Sensing (SSFF) • Switzerland - Swiss Society of Photogrammetry, Image Analysis and Remote Sensing - Syria - General Establishment of Surveying - Tanzania - Survey and Mapping Division, Ministry of Lands, Housing & Urban Development - Thailand - The Royal Thai Survey Department, Supreme Command Headquarters • Turnisia • Office de la Topographie et de la Cartographie, Surveying and Mapping Authority • Turkey • Turkish National Society of Photogrammetry and Remote Sensing • Ukraine • National Society of Photogrammetrie and Remote Sensing Ukraine • United Arab Emirates • Remote Sensing Center - United Kingdom - United Kingdom National Committee for Photogrammetry and Remote Sensing - United States - American Society for Photogrammetry and Remote Sensing

COVER:

AFRIKA (Space photo over Afric, from the Collection "Planet Erde 1997", German Aerospace Research Stablishment, DLR, Germany).

EDITOR-IN-CHIEF:

Prof. Mauricio Araya F. (Director Editorial SELPER)

Presidente Madero 795 (Ñuñoa). Santiago, Chile.

Tel: (56.2) 696.7583; Fax: (56.2) 698.1474, 698.7194.

E-mail: isprs@inach.cl





COUNCIL 1996 - 2000





PRESIDENT Lawrence W. Fritz
Lockheed Martin Corporation
14833 Lake Terrace
Rockville, MD 20853-3632, USA
Tel: +1-301-460-9046 or +1-610-531 3205
Fax: +1-301-460-0021 or +1-610-962-2058
E-mail: LFritz@nva.lmco.com



1st VICE PRESIDENT Shunji Murai (Japan)
Chair Professor, Space Technology Application and
Research, STAR Program, Asian Institute of
Technology. P.O.Box 4, Klong Luang,
Pathumthani 12120, THAILAND.
Tel: +66-2-524.5599, Fax: +66-2-524.6147
B-mail: chiwa@shunji.iis.u-tokyo.ac.jp



SECRETARY GENERAL John C. Trinder School of Geomatic Engineering University of New South Wales Sydney, NSW 2052, AUSTRALIA Tel: +61-2-9-385 5308 or 4197 Fax: +61-2-9-313 7493 E-mail: J.Trinder@unsw.edu.au



2nd VICE PRESIDENT Marcio Nogueira Barbosa General Director, INPE CP 515 Av. dos Astronautas 1758 12227 - 010 - São José dos Campos, SP, BRAZIL Tel: 55-123-25.6035; Fax: 55-123-22.9285



CONGRESS DIRECTOR Klaas Jan Beek Land Resources & Urban Sciences ITC PO BOX 6 NL-7500 AA Enschede, THE NETHERLANDS Tel: +31-53-4874.214 or 511; Fax: +31-53-4874.200 E-mail: Beek@ITC.NL



TREASURER Heinz Rüther
Dept. of Surveying & Geodetic Eng.
University of Cape Town
Rondebosch 7700, SOUTH AFRICA
Tel: +27-21-650 3573
Fax: +27-21-650 3572
E-mail: Ruther@EngFac.UCT.ac.za

E-mail: mnbisprs@ltid.inpe.br

TECHNICAL COMMISSION PRESIDENTS 1996 - 2000



COM. I - SENSORS, PLATFORMS
AND IMAGERY
President: George Joseph
Space Applications Centre
Anmedabad 380053, INDIA
Tel: + 91-79-642-3956; Fax: + 91-79-656-8073
E-mail: george@sac.ernet.in



COM. V - CLOSE-RANGE
TECHNIQUES AND MACHINE VISION
President: Hirofumi Chikatsu
Dept. of Civil Engineering - Tokyo Denki University
Hatoyama. Saitama. 350-03. JAPAN
Tel: +81-492-96-2911; Fax: +81-492-96-6501
E-mail: chikatsu@g.dendai.ac.jp



COM. II - SYSTEMS FOR DATA PROCESSING ANALYSING AND REPRESENTATION President: Ian J. Dowman Dept. of Photogrammetry & Surveying University College London Gower Street. London WCIE 6BT, U.K. Tel. +44-171-380-7226; Fax: +44-171-380-0453 E-mail: idowman@ps.ucl.ac.uk



COM. VI - EDUCATION
AND COMMUNICATIONS
President: Klaas Villanueva
Junsan Teknik Geodesi FTSP - Institut Teknologi Bandung
Jalan Ganesha 10, Bandung 40132. INDONESIA
Tel: +62-22-250- 1116; Fax: +62-22-250- 1116
Tel/Fax: (home) 62-22-2504679
E-mail: klaas@melsa.net.id



COM. III - THEORY AND ALGORITHMS President: Toni Schenk Dept. of Civil & Environmental Engineering & Geodetic Science, The Ohio State University 470 Hitchcock Hall. 2027 Neil Avenue Columbus, OH 43210-1247. USA Tel: +1-614-292-7126; Fax: +1-614-292-2957 E-mail: schenk.2@osu.edu



COM. VII - RESOURCE AND ENVIRONMENTAL MONITORING President: Gabor Remetey-Fülöpp Dept. of Lands and Mapping Ministry of Agriculture Kossuth Ter 11, H-1860 Budapest V, HUNGARY Tel: +36(1)-301-4052; Fax: +36(1)-301-4691 E-mail: gabor.remetey@f-m.x400gw.itb.hu



COM. IV - MAPPING AND GEOGRAPHIC INFORMATION SYSTEMS President: Dieter Fritsch Institute of Photogrammetry University of Stuttgart Keplerstrasse 11, D-70174 Stuttgart, GERMANY Tel: +49-711-121-3386; Fax: +49-711- 121-3297 E-mail: Dieter.Fritsch@ifp.uni-stuttgart.de

FINANCIAL COMMISSION CHAIRMAN: Armin Gruen. Chair of Photogrammetry, Institute of Geodesy and Photogrammetry, ETH-Hoenggerberg, CH-8093 Zurich, Switzerland, Fax: (41.1) 633.1101. E-mail:agruen@geod.ethz.ch.
ISPRS JOURNAL EDITOR-IN-CHIEF: Emmanuel Baltsavias. Institute of Geodesy and Photogrammetry, ETH-Hoenggerberg, CH-8093 Zurich, Switzerland.
Tel.: (41.1) 633.3042; Fax: (41.1) 633.1101. E-mail:manos@pigp.ethz.ch.
ISPRS WEBMASTER: André Strellein. Institute of Geodesy and Photogrammetry, ETH-Hoenggerberg. CH-8093 Zürich, Switzerland. Fax: (41.1) 633.1101. E-mail:andre@geod.ethz.ch.
ISPRS HIGHLIGHTS EDITOR-IN-CHIEF; Mauricio Araya F. (Director Editorial SELPER). Presidente Madero 795 (Nuñoa). Santiago, Chile. Tel: (36.2) 698.7583;

Fax: (56.2) 698.1474 or 698.7194. E-mail: isprs@inach.cl.

EDITORIAL COMMITTEE

EXECUTIVE BOARD



EDITOR-IN-CHIEF: Mauricio Araya F. (Chile)

GENERAL SUPERVISOR & ENGLISH EDITOR:

JOHN C. TRINDER (Australia)

Subdirector International Affairs: Roberto Pereira Da Cunha (Brazil)

Executive Subdirector: Jorge Tapia C. (Chile) Events Calendar News: Jane Heckman (U.S.A.)

EXECUTIVE PUBLICATIONS COMMITTEE (SELPER / CHILE) Text Editor:

Hernán Figueroa R.

Electronic Text Composition: Freddy Riquelme R.

English and E-mail Support: INSTITUTO ANTARTICO CHILENO (INACH): Patricia Vicuña, Ricardo Jaña; Gonzaló Benavides.

Design and Composition: Mauricio Araya F. & Freddy Riquelme R.

SPECIAL CONTRIBUTORS TO THIS ISSUE

(U.S.A.) (Japan) Lawrence W. Fritz Shunji Murai John C. Trinder (Australia) Heinz Rüther (South Africa) Klaas J. Beek (The Netherlands) Antonio Mazzei F., Cecilia Mosso, Paulo Araya F. Hildegard Makowka, Harald Mehl, Klaus Reiniger (Germany) K. B. Atkinson, David Tait (U.K.) George Joseph Ian J. Dowman (Ìndia) (U.K.) (U.S.A.) Toni Schenk Dieter Fritsch (Germany) Hirofumi Chikatsu (Japan) Klaas Villanueva (Indonesia) Gabor Remetey-Fülöpp (Hungary Luigi Mussio Emmanuel Baltsavias (Switzerland

INVITATION:

All ISPRS Members are kindly invited to submit information in according to the ISPRS Content Policy for Highlights. For E-mail please use PC/MAC Compatible Formats, specially if Logos and Photos are used. Alternative languages can be requested at: isprs@inach.cl.

COMPOSITION, SCANNING & POSTSCRIPT BY:

POSTSCRIPT BY:
G.C.A Publicidad
Catedral 1063, local 1053, Santiago,
Chile. Tel/fax: (56.2) 699. 4851.
PRINTED BY: Editorial Universitaria
San Francisco 454, Santiago, Chile.
Fax: (56.2) 639. 8696.
EDITED BY: SEPPER Editiones:
Presidente Madero 795 (Núñoa).
Santiago, Chile. Fax: (56.2) 698.1474,
Tel: (56.2) 696.7583, E-mail: isprs@inach.cl.



ISSN 0717-2931

TABLE OF CONTENTS

http://www.geod.ethz.ch/isprs

EDITORIAL Shunji Murai, First Vice- President ISPRS5					
• TERMS OF REFERENCE (TOR) AND CONTACT ADDRESSES, 1996 - 2000 ISPRS TECHNICAL COMMISSIONS (TC) AND WORKING GROUPS (WG)					
- Technical Commission I: George Joseph (India)					
- Technical Commission II: Ian J. Dowman (U.K.)					
, ,					
- Technical Commission IV: Dieter Fritsch (Germany)					
- Technical Commission V: Hirofumi Chikatsu (Japan)					
- Technical Commission VI: Klaas Villanueva (Indonesia)					
- Technical Commission VII: Gabor Remetey-Fülöpp (Hungary)					
REPORT ON SPECIAL EVENTS OF INTEREST FOR ISPRS					
- Report on 1997 Open Meeting on Human Dimensions of Global Change					
Research Community. 12 - 14 June 1997, Laxenburg, Austria					
by John C. Trinder, ISPRS Secretary General					
- Report of the Fortieth Session of U.N. COPUOS (Committee for the Peaceful					
Uses of Outer Space). 9 - 11 June 1997, Vienna, Austria by John C. Trinder, ISPRS Secretary General					
- Report of the 14 th U.N. Regional Cartographic Conference in Asia and Pacific.					
3 - 7 February 1997, Bangkok, Thailand.					
by Shunji Murai, First Vice-President ISPRS					
- Sixth "Synergy of Remotely Sensed Data" Workshop.					
17 - 18 February 1997, Enschede, The Netherlands					
by Tsehaie Woldai, The Netherlands					
- Report on ICORG '97 (International Conference on Remote Sensing					
and GIS). 18 - 21 June 1997, Hyderabad, India					
- Report on the Sixth United Nations Regional Cartographic Conference					
for the Americas. 2 - 6 June 1997, U.N. Headquarters, New York, U.S.A.					
by Lawrence W. Fritz, ISPRS President					
DRAFTI E AFTORDO ONOTATNINO MEMBERO					
• PROFILE OF ISPRS SUSTAINING MEMBERS					
- Contact Addresses (35 Sustaining Members)					
- Autometric Incorporated					
- Space Imaging Eosat					
ISPRS EVENTS CALENDAR (1st July 1997 Version)					
- by Jane Heckman (U.S.A.) and L. W. Fritz (U.S.A.)					
- by Jano Hookinan (O.S.A.) and E. W. Hilz (O.S.A.)					
SPECIAL INTEREST INFORMATION					
- Main ISPRS Technical Commission / Working Groups Events					
- ISPRS Highlights 1996 - 2000 Content Plan					
- ISPRS Highlights Advertisement Policy					
- ISPRS Highlights Advertisement Prices					

SPONSORS CONTRIBUTION

LOCKHEED MARTIN CORP. (outside back cover), KODAK (inside front cover), Japanese Association of Surveyors-JAS (page 55), DLR-Germany (page 4), ITC-The Netherlands (page 51), SELPER-Latinamerican Society for Remote Sensing (page 52, 53, 54, 56).



GERMAN AEROSPACE RESEARCH ESTABLISHMENT (DLR)




DLR PROMOTES INTERNATIONAL COOPERATION



Iceland

HELPING TO STUDY ENVIRONMENTAL CONDITIONS AND DISASTER **ASSESMENTS FROM NORHT POLE** TO SOUTH POLE.

Antarctic Peninsula



VIII LATINAMERICAN SYMPOSIUM ON REMOTE SENSING



SELPER/Venezuela, Lic. Ramiro Salcedo, Instituto de Ingenierla, A.P. 40200, Caracas 1040-A, Venezuela, Tel: (58.2) 943.2122 Fax: (58.2) 943.1011. E-mail: fii@conicit.ve



GERMAN AGENCY FOR INTERNATIONAL COOPERATION GERMANY 22, July - 17 August, 1997

COURSE ON REMOTE SENSING AND SIG TROPICAL FOREST AND NATURAL RESOURCES

CONTACT ADDRESSE

- Dr. Erich Mies, DSE / ZEL, Fax: (49) 8157-38227.
- German Embassy (for every country).
 Dr. Harald Mehl, University of Münich / DLR E-mail: harald.mehl@dlr.de



CHILEAN ANTARCTIC

REGIONAL WORKSHOP ON SATELLITE **MICROWAVE (SAR) APPLICATIONS** FOR ANTARCTIC RESOURCES Santiago, Chile. February 1998

CONTACT ADDRESSES:

- Dr. Klaus Reiniger, DLR. Fax: (49) 8153-28.1443
- · Mr. Antonio Mazzei, INACH. E-mail: pvicuna@inach.cl



EDITORIAL



Dear Colleagues:

It is my great honour to continue to contribute to the operation and advancement of ISPRS as First Vice President for the period of 1996-2000. I am very pleased to inform you that is the first time that Council members have come from six different continents. It tells us that ISPRS has become a really international Society. My major roles as First Vice President are to conclude the achievements of ISPRS in the 20th century, and to navigate a direction to be taken in the 21st century.

As the representative from Asia, it will be my task to recruit Asian leaders who will follow my endeavours to encourage and promote the advancement of photogrammetry, remote sensing and GIS as well as human networks in Asia. I still continue the position of General Secretary of Asian Association on Remote Sensing (AARS), a regional member of ISPRS, through which I can introduce new ideas to support ISPRS activities.

As First Vice President I am responsible for policy issues on ISPRS awards, and I have initiated the "Young Author's Awards" which have continued since the Washington Congress in 1992. I want to seek a more stable fund to encourage young and outstanding scientists to participate within the scope of ISPRS. I am sure that the two sessions at which the ten "Young Author's Awards" recipients presented their awarded papers, were one of the best sessions at Vienna Congress. I believe that such young scientists should share in the ISPRS Congresses and other activities. Otherwise the Society will be criticised as "the society of rich people" or "the society of seniors".

As a past President, I appreciate Mr. Lawrence W. Fritz, the President and his partner Prof. Dr. John Trinder, Secretary General for their energy and hard work, that has always been the tradition of ISPRS leaders. I take this opportunity to request all ISPRS members to support the Council in order to create "a good society". We, the Council should demonstrate the benefit of ISPRS membership. In this respect, the Council is now trying to improve information service to ISPRS members in the form of ISPRS Bulletin, "ISPRS Highlights", and its world wide web (WWW) page.

On behalf of the ISPRS Council, I thank Sustaining Members for their financial support. We try to return our thanks to the Sustaining Members by providing the latest information about highly advanced technologies through ISPRS Highlights, mid-term symposia and/or ISPRS congresses.

I hope that all of our readers will enjoy reading this ISPRS bulletin. Any positive and constructive comments would be most welcome.

With my best regards,

Shunji Murai First Vice President,



6

TERMS OF REFERENCE (TOR) 1996-2000 ISPRS TECHNICAL COMMISSIONS (TC) AND WORKING GROUPS (WG)

COMMISSION I: SENSORS, PLATFORMS AND IMAGERY

President:

George JOSEPH Space Applications Centre Indian Space Research Organisation Ahmedabad 380 053 INDIA

Tel: +91 79 642 3956 Fax: +91 79 656 8073 E-mail: george@sac.ernet.in



A.K.S. GOPALAN Space Applications Centre Associate Director Ahmedabad 380 053 **INDIA**

Tel: +91 79 656 8971 Fax: +91 79 674 1626 E-mail: george@sac.ernet.in

V. JAYARAMAN ISRO Headquarters Antariksh Bhavan New Bel Road Bangalore 560 094 **INDIA**

Tel: +91 80 341 6358 Fax: +91 80 341 5298 E-mail: vjay@isro.ernet.in

COMMISSION I.- TERMS OF REFERENCE:

- Planning for aerial and space missions
- Design, construction, testing, installation and calibration of analogue and digital imaging sensors
- Design and performance of data reception and preprocessing systems
- Geometric and radiometric properties of image data and quality standards, and factors (environmental and others) affecting data quality
- Technical systems for recording sensor data, film scanners and auxiliary data (time, position, attitude etc.) and media (film, magnetic, optical etc.)
- Pre-processing techniques to generate datasets suitable for analysis and measurements (radar image syn-



thesis, multi-sensor integration, radiometric and geometric corrections etc.)

WG I/1.- SENSOR PARAMETER STANDARDISATION AND CALIBRATION

Chair:

Manfred SCHROEDER Head, Optical RS Division Institute of Optoelectronics German Aerospace Research Establishment DLR, Postfach 11 16, D-82230 Wessling **GERMANY**



Co-Chair:

Alan BELDWARD Joint Research Centre Space Applications Institute I-21828 Ispra (Va) **ITALY**

Tel: +39-332-789298 Fax: +39-332-789536 E-mail: alan.belward@irc.it

Secretary:

Wolfgang KORNUS Institute of Optoelectronics German Aerospace Research Establishment DLR, Postfach 11 16, D-82230 Wessling **GERMANY**

Tel: +49 8153-28-2790 Fax: +49 8153-28-1444 E-mail: ms@zeus.oe.op.dlr.de

WG I/1 .- TERMS OF REFERENCE:

Standardisation of definitions and measurement of various sensor specification related parameters, such as spectral resolution, radiometric sensitivity etc.



- Techniques and procedures for laboratory calibration of sensors
- In-flight calibration of sensors, including atmospheric correction and development of standard calibration sites and procedures
- Calibration of non-metric airborne sensors
- Calibration, characterisation and evaluation of image scanners
- Collaboration with organisations involved in the standardisation of imaging devices and components used in imaging, such as CEN, ISO, IEC, SPIE and CIE.
- Participation with the CEOS Working Group on Calibration and Validation

WG I/2.- PRE-PROCESSING ARCHIVAL AND DISSEMINATION OF IMAGE DATA

Chair:

Dan ROSENHOLM GAF, Nordic Office Ekvagen 4 S-195 44 Marsta SWEDEN

Tel: +46 8 591 236 75 Fax: +46 8 591 237 81

E-mail: dan.rosenholm@bahnhof.se

Co-Chair:

Jolyon THURGOOD Director, International Business Development Space Imaging 9351 Grant St, Suite 500 Thornton CO 80229-4360 USA

Tel: +1 303 254 2102 Fax: +1 303 254 2217

E-mail: jthurgood@spaceimage.com

WG I/2.- TERMS OF REFERENCE:

- Pre-processing algorithms, including platform modelling, noise removal, radiometric normalisation etc.
- Pre-processing algorithms and architectures for SAR (including Interferometric SAR)
- Data archival technology, including hardware, data compression technology etc.
- Data distribution and dissemination, especially for operational use with fast turn around time

WG I/3.- SENSORS AND PLATFORMS FOR TOPOGRAPHIC SURVEY

Chair:

Karsten JACOBSEN Universitat Hannover Niemburger Straße 1 D-30162 Hannover GERMANY

Tel: +49 511-762-2485 Fax: +49 511-762-2483

E-mail: karsten@ipi.uni-hannover.de



Co-Chair:

T. NATARAJAN

Director

Institute of Remote Sensing

Anna University

Madras 600 025

INDIA

Tel: +91 44 235 1723 Fax: +91 44 235 2166

E-mail: annalib@sirnetm.ernet.in

WG I/3.- TERMS OF REFERENCE:

- Specifications of missions (mode of stereo coverage, swath, orbital characteristics, spatial resolution, payload configuration etc.)
- Design and realisation of aerial and space-borne sensors for cartographic mapping
- On-board data processing
- Systems for position and attitude evaluation and control
- Processing techniques for multisensor data integration
- Interferometric SAR applications for DTM generation
- Design, realisation and calibration of airborne laser scanning systems

WG I/4.- MICROWAVE AND OPTICAL SENSORS FOR GEOSPHERE-BIOSPHERE STUDIES

Chair:

Jean Louis FELLOUS
Director, MEDIAS-FRANCE
CNES - Bpi2102
18 avenue Edouard-Belin
31401 Toulouse Cedex 4
FRANCE

Tel: +33 5 61 28 22 09 Fax: +33 5 61 28 29 05

E-mail: fellous@medias1.cst.cnes.fr

Co-Chair

John MILLER

Director, Earth Observations Laboratory Institute for Space and Terrestrial Science York University

4850 Keele St

North York, Ontario M3J 3K1

CANADA

Tel: +1 416 665 5407 Fax: +1 416 665 2032

E-mail: miller@eol.ists.ca

WG I/4. - TERMS OF REFERENCE

- Survey of developments of global observing optical and microwave systems for land and ocean
- Development of new technologies and techniques in microwave sensor design, including interferometric, polarimetric and multi-frequency SAR systems
- Assessment of an end-to-end radiometric calibration procedures of microwave imaging systems including error analysis and error reduction techniques





SENSORS, PLATFORMS AND IMAGERY COMMISSION 1 1996 - 2000 ISPRS TECHNICAL COMMISSION I SYMPOSIUM

"EARTH OBSERVATION SYSTEM FOR SUSTAINABLE DEVELOPMENT"

BANGALORE, INDIA FEBRUARY 23 - 27, 1998

ORGANISED BY

- ISPRS Technical Commission I Ahmedabad, INDIA
- Indian Society of Remote Sensing Dehradun, INDIA

SPONSORED BY

 Indian Space Research Organisation (ISRO) Bangalore, INDIA

CALL FOR PAPERS

Papers are invited for presentation at the Symposium. The important dates for the papers are as follows:

Deadline for abstracts:
 Notification of acceptance:
 Deadline for complete manuscript:
 Nov. 15, 1997

Please send an extended abstract (about 2 A-4 size single spaced pages) to the Symposium Secretariat for evaluation and consideration for presentation at the Symposium. Instructions for authors will be mailed out together with notification of acceptance of the paper. The Proceedings of the Symposium will be published in the Archives Series of the ISPRS.

LANGUAGE

Papers may be presented in any of the three official ISPRS languages: English, French and German. The operating language of the Symposium will be English. Translation services will not be provided.

TECHNICAL SESSIONS

The Technical sessions will be arranged from Wednesday, February 25 to Friday, February 27, 1998. If necessary, sessions may be held in parallel.

TUTORIALS

The following two tutorials will be organised on February 23 and 24, 1998. Both the tutorials will be conducted parallely.

a) Tutorial on Electro-Optical Sensors for Remote Sensing

This tutorial will cover various aspects of Electro-Optical Sensors including evaluation of sensor specifications, calibration techniques, inter-sensor calibration, hardware aspects, relation of sensor parameter and application potential, etc. Visits to ISRO Satellite Centre, Banagalore will be arranged on February 24, 1998, which will provide a glimpse of the satellites and sensors developmental activities in ISRO.

b) Tutorial on Image Pre-processing

The tutorial will cover pre-processing algorithm, platform modelling, noise removal, radiometric normalisation, data

product generation and dissemination, data archival, etc.

Visit to the Regional Remote Sensing Service Centre, Bangalore will be arranged on February 24, 1998, which will provide an overview of pre-processing and image analysis activities.

The final registration form will be mailed in September, 1997 to those who respond by sending the Pre-Registration form.

TOURIST INFORMATION

About Bangalore

Karnataka, in India is a state of charming contrasts with the modern blending harmoniously with the old. Here, bustling industries nestle comfortably with the easy going relaxed pace of life. No where is this seen better, than in Bangalore, the capital city of Karnataka. The beautiful garden city with temperature ranging from 16°C in winter to 32°C in summer, has today emerged as Asia's fastest growing metro. And with a population of 5.2 million and an area of 380 km²., makes it the fifth largest city in India. Connected as it is to all major cities of India and Singapore by Air, anywhere in the world by Air Cargo and major cities by rail and road. A striking example of perfect balance between modern lifestyle and traditional values.

The city for all seasons

Any time is a good time to be in Bangalore, the city for all seasons. See it in spring when the blooming flowers are at their brilliant best in the many parks and gardens. Enjoy the summer months when the city comes alive to festivals and fairs, races, exhibitions and bargain sales. You will surely fall in love with Bangalore in autumn, when the stately buildings of Bangalore take on a dream-like appearance and the morning mist at Cubbon Park has a mystic quality about it. Winter at Bangalore is like no other place. Not too cold to keep you indoors but cold enough to enjoy the outings in the sun. As the rainfall here is about 92 cm per year, it is all-weatherjoy. You can picnic under the Big Banyan Tree at Ramohalli or have a date with nature at Pearl Valley. Or drive up to Nandi Hills for a breathtaking view from the top. One could take a few days off and enjoy the Marvellous attractions of Mysore, Bellur, Halebeedu or more on to the neighbouring states each one again has a lot of unique attractions of its own. There is never a dull moment when you are at Bangalore.

ADDRESS FOR CORRESPONDENCE AND INQUIRIES TO SYMPOSIUM SECRETARIAT

Mr. V. Jayaraman, Dy. Director, EOS ISRO HQ, Antariksh Bhavan New BEL Road, Bangalore 560 094. INDIA Tel No + 9180 3416358, Fax No. + 9180 3415298 Email vijay@.isro.ernet.in




HAKODATE


International Symposium on

REAL - TIME IMAGING AND DYNAMIC ANALYSIS

Hakodate, Japan, June 2 - 5, 1998







SYMPOSIUM TIMETABLE

Deadline for Abstracts: January 15, 1998 Deadline for Full Papers: April 30, 1998

Notification of Acceptance to Authors: February 28, 1998 Full Papers Young Author's Award: Feb. 28, 1998

ISPRS TECHNICAL COMMISSION V: CONTACT ADDRESS

President: Dr. Hirofumi Chikatsu. Dept. of Civil Engineering - Tokyo Denki University, Hatoyama. Saitama. 350-03. JAPAN. Tel: +81-492-96-2911; Fax: +81-492-96-6501, E-mail: chikatsu@g.dendai.ac.jp.

Secretary ISPRS Commission V: Dr. Eihan Shimizu. Dept. of Civil Engineering, University of Tokyo. Hongo 7-3-1, Bunkyo - ku, Tokyo 113, Japan. Fax: 81-5689-7290. E-mail for general inquiries: shimizu@planner.t.u-tokyo.ac.jp. E-mail for submission of Abstracts: abstract@planner.t.u-tokyo.ac.jp.

- Data normalisation for long term data comparison
- Optical-microwave data integration techniques

WG I/5.- ADVANCED PLATFORMS AND SENSORS

Chair:

Takashi MORIYAMA
Earth Observation Research Centre (EORC)
National Space Development
Agency of Japan (NASDA)
1-9-9 Roppongi, Minato-ku
Roppongi First Building 13F
Tokyo 106
JAPAN

Tel: +81 3 3224 7053 Fax: +81 3 3224 7052

E-mail: moriyama@eorc.nasda.go.jp



Co-Chair:

K. TYAGARAJAN ISRO Satellite Centre Airport Road Bangalore 560 017 INDIA

Tel: + 91 80 526 7784 Fax: +91 80 526 8544 E-mail: ktr@isac.ernet.in

WG I/5 - TERMS OF REFERENCE:

- Small satellites for earth observation; complexity of satellite realisation, reliability and cost
- Platform guidance, navigation and positioning: integration of GPS and orientation systems
- High resolution imaging spectrometer for ocean colour, mineral exploration etc.
- Review of realisation of new sensors such as smart sensors, polarisation sensors, pollution monitoring, laser altimeter, rain radar

COMMISSION II:

SYSTEMS FOR DATA PROCESSING, ANALYSIS AND REPRESENTATION

President:

Ian DOWMAN
Department of Photogrammetry
and Surveying
University College London
Gower Street
London WC1E 6BT
UNITED KINGDOM
Tel: +44 171 380 7226
Fax: +44 171 380 0453

E-mail: idowman@ps.ucl.ac.uk

Secretary:

Ray HARRIS
Department of Geography
University College London
26 Bedford Way
London WC1H 0AP
UNITED KINGDOM
Tel: +44 171 380 7583

Fax: +44 171 380 7565 E-mail: rharris@geog.ucl.ac.uk

Administrative Secretary:

Beverly ADAMS
Department of Photogrammetry and Surveying
University College London
Gower Street
London WC1E 6BT,
UNITED KINGDOM



Tel: +44 171 380 7226 Fax: +44 171 380 0453

E-mail: badams@geog.ucl.ac.uk

COMMISSION II - TERMS OF REFERENCE:

- Design and development of systems for measurement, processing, analysis, representation and storage of photogrammetric, remote sensing and GIS data
- Study and evaluation of system integration aspects for photogrammetry, remote sensing and GIS data processing
- Analysis of systems and their components for automated, semi-automated and manual digital processing systems
- Development of systems and technologies for radar data processing
- Study of real-time mapping technologies
- Standardisation of digital systems for photogrammetry, remote sensing and GIS

WG II/1.- REAL TIME MAPPING TECHNOLOGIES

Chair:

Rongxing LI
Department of Civil & Environmental Engineering and
Geodetic Science
The Ohio State University
470 Hitchcock Hall
2070 Neil Avenue
Columbus, OH 43210-1275

USA

Tel: +1 614 292 6946 Fax: +1 614 292 2957 E-mail: li.282@osu.edu

Co-Chair:

Holger SCHADE Leica AG CH 9435 Heerbrugg

SWITZERLAND

Tel: +41 71 727 3239 Fax: +41 71 727 4691 E-mail: hschah@lah.leica.ch

Secretary:

Charles TOTH
Centre for Mapping
The Ohio State University
1216 Kinnear Road
Columbus, OH 43212
USA

Tel: +1 614 292 7681 Fax: +1 614 292 8064

E-mail: toth@cfm.ohio-state.edu

WG II/1 .- TERMS OF REFERENCE

- Design and development of integrated real time mobile data collection systems and autonomous vehicle navigation systems including: techniques such as GPS, INS and wheel sensors and mapping sensors, such as CCD cameras, laser rangers and radar devices
- Research in real time processing of mobile mapping data
- Systems aspects related to sensor calibration, data reduction and optimisation, and sensor information processing
- Automation of information extraction from mobile mapping sensor data
- Integration of navigation and mapping sensors

WG II/2.- SOFTWARE AND MODELLING ASPECTS FOR INTEGRATED GIS

Chair:

Manfred EHLERS ISPA University of Vechta PO Box 1553 D 49364 Vechta GERMANY

Tel: +49 4441 15423 Fax: +49 4441 15445

E-mail: mehlers@ispa.uni-osnabrueck.de

Co-Chair:

Mark GAHEGAN
Dept. of GIS
Curtin University of Technology
PO Box U 1987

Perth 6001 WA AUSTRALIA Tel: +619 351 3309

Fax: +619 351 3309

E-mail: mark@cs.curtin.edu.au

Secretary:

Magdalena GELHAUS Environmental Sciences University of Vechta P.O. Box 1553 D-49364 Vechta GERMANY

Tel: +49 4441-15420 Fax: +49 4441-15445

E-mail: mgelhaus@ispa.uni-vechta.de

WG II/2.- TERMS OF REFERENCE

- System design for integration of GIS and image analysis
- Determination of appropriate procedures for data exchange and interoperability through open GIS standards and intelligent interface design
- Data fusion within integrated GIS
- Development of new benchmark procedures for the whole range of integrated GIS functionality
- Visualisation techniques especially to support data quality assessment
- Interaction between humans and machines
- Low cost mapping and GIS integration systems
- Collaboration with others on spatial-temporal aspects of GIS

WG II/3.- SPATIAL DATA HANDLING TECHNOLOGIES

Chair:

Henrik OSTERLUND Centre for Earth Observation Joint Research Centre I-21020 ISPRA (VA) ITALY

Tel: +39 332 785 252 Fax: +39 332 785 461

E-mail: henrik.osterlund@jrc.it

WG II/3.- TERMS OF REFERENCE

- Composition and transmission of raster data formats
- Vector data format and topological models
- Spatial data models
- Data base management systems for spatial data in a heterogeneous environment
- High volume storage media
- High performance I/O sub-systems
- Cataloguing and data dictionaries
- Data exchange between heterogeneous environments, hardware and software, use of WWW and other networks



2000 XIX ISPRS CONGRESS AND EXHIBITION "GEOINFORMATION FOR ALL"



The Netherlands Society for Earth Observation and Geoinformatics (NSEOG) has the honor to organize the 19th ISPRS Congress and Exhibition in the year 2000. For the Netherlands, a densely populated country with high demands on physical and scientific infrastructures, the geoinformation sciences and corresponding industry are vitally important. Early land reclamation dating back to the Tenth Century would not have been possible without a mastery of land surveying techniques. Throughout history, there has been an everincreasing demand for accurate maps from the maritime user society at large. This earned Dutch cartographers such as Ortelius, Mercator and Blaeu an international reputation during the 16th and 17th century.

The ISPRS Congress was held in the Netherlands in 1948, when Professor Schermerhorn, geodesist and first Prime Minister after World War II, was president of ISPRS. For the Netherlands the important result of this Congress was the establishment of ITC, the International Institute for Aerospace Surveys and Earth Sciences, in 1950 upon the ISP's recommendation. ITC offers training for students mainly from developing countries and plays a leading role in the production of geographical information in these countries. In the year 2000 ITC will celebrate its 50th anniversary. Many of the almost 15,000 alumni of ITC are expected to attend both the ISPRS Congress and the ITC anniversary programme. Hence the motto of the Congress:

GEOINFORMATION FOR ALL

The 19th ISPRS Congress and Exhibition with the theme Geoinformation for All will be organized at the RAI International Exhibition and Congress Center in Amsterdam. Venue dates for the Congress are Sunday, July 16, 2000 until Sunday, July 23, 2000. The main body of the Congress will be preceded by tutorials (to be organized on location) on Friday, July 14, 2000 and Saturday, July 15, 2000 and followed by in-depth workshops starting Monday, July 24, 2000 and ending Wednesday, July 26, 2000. Thus the programme consists of three components: tutorials, the main body of the Congress and in-depth workshops

- Tutorials are refresher and advanced courses to upgrade knowledge in specific fields.
- Main body of the Congress is composed of technical and poster sessions, an exhibition, and General Assemblies.
- C) The in-depth workshops are held after the Congress and enable in depth discussion by experts on selected themes.

Potal number of papers for the ISPRS 1000 Coursess are:

700 Poster presentations

304 Papers in Technical sessions of which 76 invited papers

226 Papers in Workshops

4 General Assemblies

A major component of the 19th ISPRS Congress will be the commercial and scientific exhibition that will provide participants insight into up-to-date developments in photogrammetry and remote sensing. Amsterdam RAI has ample space for this exhibition adjacent to the meeting rooms.

A homepage with information about the 19th ISPRS Congress and Exhibition is presently under construction and presumed operational early 1997. Currently, information is available from the Congress secretariat at isprs@itc.nl e-mail address. For a coherent programme and to ensure a spirit of great international cooperation and solidarity pre- and post-Congress tourists visits as well as exiting social events will be organised.

Members organizing committee for the 19th ISONS Congress and Exhibition are:

Prof. Dr. K.J. (Klaas-Jan) Beek, Congress Director, ITC; Prof. Dr. M. (Martien) Molenaar, Scientific Director, ITC; Dr. F.D. (Freek) van der Meer, Secretary, ITC; Mrs. S. (Saskia) Tempelman, Secretariat,

ITC; Ir. R. (Rob) Neleman, Treasurer, Cadastre; Ir. G.J.A. (Gerard) Nieuwenhuis, Member, DLO-SC

Altifrael and minuscript deadlines and other aminumiestion scheduled are:

First announcement	January 1998
Exhibition Call Brochure	April 1998
Call for papers	March 1999
Second announcement	July 1999
Deadline for Abstracts	September 1999
Deadline for manuscripts	March 2000
Preliminary Programme	April 2000
Final Programme	July 2000
Exhibition Guidebook	July 2000
List of registrants	July 2000

AMSTERDAM RAI, INTERNATIONAL EXHIBITION AND CONGRESS CENTER

The 19th ISPRS Congress and Exhibition will be held in the Amsterdam RAI International Exhibition and Congress Center which is situated in one of Amsterdam's green and leafy suburbs, only 3 kilometer from the historic city center and 10 kilometers from Amsterdam Schiphol Airport. Over 1000 international meetings lasting anywhere from three days to several weeks have been successfully organized in Amsterdam RAI during the past 30 years. Annually the RAI welcomes over 2.5 million visitors to its exhibitions, trade fairs and congresses and hosts an average of 50 major international congresses and numerous smaller meetings and events. The RAI has 22 conference halls and meeting rooms with a seating capacity of 16 up to 1,750 persons surrounded by spacious lounges, located under one roof. A total of 11 multipurpose exhibition halls of 990 sq m up to 18,000 sq m will be the floor for a technical exhibition. The RAI has its own harbour from which boat trips through Amsterdam's ring of canals can be made.

PROFESSIONAL CONGRESS ORGANIZATION BUREAU

To ensure the best possible preparation and smooth running of the 19th ISPRS Congress, a professional Congress organizer, Holland Organizing Center (HOC), is involved. HOC was founded in 1958 and with a permanent staff of 20 handles 25-30 meetings per year.

AMSTERDAM: HISTORICAL AND CULTURAL CITY

Amsterdam, the capital of the Netherlands and location for the 2000 ISPRS Congress, was once the world capital for the production of maps and globes. Its richness in culture, theaters, museums and restaurants draws huge numbers of visitors from all over the world. The Netherlands is also the gateway to other tourist attractions in Europe. Amsterdam, with its 700,000 inhabitants is a city with a highly individual atmosphere created by its beautiful symmetrical rings of canals with over 1000 bridges, its sense of energy and purpose, and its cultural treasures. The 1987 Cultural Capital of Europe has 42 muse-ums including the Rijksmuseum, the Van Gogh museum and the Municipal ('Stedelijk') museum. It also is home to the famous Royal Concertgebouw Orchestra, the Dutch National Ballet, the Dutch Dance Theater and the Dutch Opera.

Schiphol Amsterdam international airport is a modern airport which has direct scheduled flights to 220 cities in 94 countries by 85 airlines. The RAI Congress center has its own railway station providing direct (8 minute) service to the airport every 15 minutes. All hotels in the city center can be reached by train, tram, bus or metro in less than 20 minutes while several hotels are located in walking distance from the RAI.

MEET IN AMSTERDAM

WELCOME TO THE

XIX CONGRESS OF THE INTERNATIONAL SOCIETY FOR PHOTOGRAMMETRY AND REMOTE SENSING

"GEO-INFORMATION FOR ALL"

AMSTERDAM, THE NETHERLANDS 14TH - 26TH JULY 2000





ISPRS CONGRESS DRECTOR: Prof. Klaas Jan Beel

Land Resources & Urban Sciences, ITC
PO BOX 6. NL-7500 AA Enschede, THE NETHERLANDS
Tel: +31-53-4874.214 or 511; Fax: +31-53-4874.200, E-mail: Beek@ITC.NL



HIGHLIGHTS ISPRS

WG II/4.- SYSTEMS FOR PROCESSING SAR DATA

Chair:

Douglas CORR Room 1004, A8 Building Space Department DERA, Farnborough Hampshire GU14 0LX UNITED KINGDOM

Tel: +44 1252 392 781 Fax: +44 1252 396 331

E-mail: d_g_corr@scs.dra.hmg.gb

Co-Chair:

David STANLEY
PCI Enterprises Ltd
50 West Wilmot Street
Richmond Hill
Ontario
CANADA L4B 1M5

Tel: +1 905 764 0614 Fax: +1 905 764 9604 E-mail: stanley@pci.on.ca

Secretary:

Dawn WILLIAMSON Use address of Douglas Corr

WG II/4.- TERMS OF REFERENCE

- Integration of algorithms for processing SAR data, such as geocoding, stereoscopic matching, feature extraction, into accessible user systems
- Integration of SAR data with other data
- Provision of information on SAR to improve accessibility
- Promotion of user-friendly SAR software

WG II/5.- SYSTEMS FOR INTEGRATED GEOINFORMATION PRODUCTION

Chair:

Charlotte GURNEY
National Remote Sensing Centre Ltd
Delta House
Southwood Crescent
Farnborough, Hants GU14 0NL
UNITED KINGDOM

Tel: +44 1252 362 000 Fax: +44 1252 375 016 E-mail: cgurney@nrsc.co.uk

WG II/5.- TERMS OF REFERENCE

- Design of systems for specific processes or applications which involve the use of multiple sensors and image processing techniques, for example, for monitoring crop growth
- Integration of techniques for correction and analysis
- Standards for systems
- Methods of design and of testing performance

WG II/6.- INTEGRATION OF IMAGE UNDERSTANDING INTO CARTOGRAPHIC SYSTEMS

Chair:

David McKEOWN
Digital Mapping Laboratory
School of Computer Science
Carnegie Mellon University
Pittsburg PA 15213-3819
USA

Tel: +1 412 268 2626 Fax: +1 412 681 5576 E-mail: dmm@cs.cmu.edu

Co-Chair:

Olivier JAMET
Laboratoire Matis
IGN
2 Avenue Pasteur
F-94160 St Mande
FRANCE

Tel: +33 143 988 069 Fax: +33 143 988 581 E-mail: jamet@houat.ign.fr

Secretary:

Chris McGLONE Digital Mapping Laboratory School of Computer Science Carnegie Mellon University Pittsburg PA 15213-3819 USA

Tel: +1 412 268 2524 Fax: +1 412 681 5576 E-mail: jcm@cs.cmu.edu

WG II/6.- TERMS OF REFERENCE

- Semi automatic and automatic cartographic feature extraction, especially the system integration aspects
- Automatic extraction and exploitation of surface material information
- Integration of digital photogrammetric systems and computer graphics for visualisation and simulation
- Utilisation, verification and update of spatial data bases
- Integration of photogrammetric knowledge and techniques into computer vision algorithms and systems
- Application of computer vision algorithms to various sensor and acquisition geometries

WG II/7.- PRACTICAL AND IMPLEMENTATION ISSUES IN DIGITAL MAPPING

Chair:

John THORPE Analytical Surveys Inc 1953 Jamboree Drive Colorado Springs CO 80920 USA

Tel: +1 719 593 0093 Fax: +1 719 528 5093 E-mail: jthorpe@anlt.com

Co-Chair:

José COLOMER Institut Cartográphic de Catalunya Parc de Montjuic 08038 Barcelona SPAIN

Tel: +34 3 425 29 00 Fax: +34 3 426 74 42 E-mail: colomer@icc.es

Secretary:

Wolfgang SCHICKLER Analytical Surveys Inc 1953 Jamboree Drive Colorado Springs CO 80920 USA

Tel: +1 719 593 0093 Fax: +1 719 528 5093 E-mail: wolfgang@anlt.com

WG II/7.- TERMS OF REFERENCE

- Establishment of a forum for exchange of information and ideas between manufacturers, researchers and users
- Discussion and determination of user requirements with manufacturers, and preparation of action plans for implementation
- Discussion and reporting on standard data transfer formats for digital systems
- Collaboration with other groups such as OEEPE and Open GIS Consortium (OGC)

WG II/8.- DIGITAL SYSTEMS FOR IMAGE ANALYSIS

Chair:

Christian HEIPKE

Chair for Photogrammetry and Remote Sensing

TU Munich Arcisstrasse 21 D 80333 Munich GERMANY

Tel: +49 89 2892 2671 Fax: +49 89 2809 573

E-mail: chris@photo.verm.tu-muenchen.de

Co-Chair:

Tapani SARJAKOSKI Finnish Geodetic Institute Geodeetinrinne 2 (PL15) FIN 02431 Masala FINLAND

Tel: +358 9 2955 5206 Fax: +358 9 2955 5200

E-mail: tapani.sarjakoski@fgi.fi

Secretary:

Konrad EDER
Chair for Photogrammetry and Remote Sensing
TU Munich
Arcisstrasse 21
D 80333 Munich
GERMANY

Tel: +49 89 2892 2671 Fax: +49 89 2809 573

Email: konni@photo.verm.tu-muenchen.de

WG II/8.- TERMS OF REFERENCE

- Procedures and systems for automatic image orientation, generation of digital terrain models, and orthoimage generation from airborne and space-borne sensors
- Semi-automatic extraction of GIS and CAD data
- Procedures and systems for revision of spatial data bases
- Implementation and study of effects of data compression
- Integration of input and output devices such as image scanners and raster plotters
- Practical issues of digital photogrammetric systems including efficiency, quality control and economy

COMMISSION III: THEORY AND ALGORITHMS

President:

Toni SCHENK
Department of Civil and
Environmental Engineering and
Geodetic Science
The Ohio State University
470 Hitchcock Hall
2070 Neil Avenue



Columbus, OH 43210-1247

USA

Tel: +1 614 292-7126 Fax: +1 614 292-2957

E-mail: aschenk@magnus.acs.ohio-state.edu

Scientific Secretary:

Kim BOYER



ECO BP'98

COMMISSION VII 1996-2000

INTERNATIONAL SYMPOSIUM ON RESOURCE AND ENVIRONMENTAL MONITORING LOCAL, REGIONAL, GLOBAL

Budapest, 1-4 September 1998



SYMPOSIUM TIMETABLE

1	Deadline for Abstracts	October 15, 1997	Deadline for Originals	April 15, 1998
	Notification of Acceptance to Authors	January 15, 1998	Preliminary Program	July 15, 1998

For More Information Please Visit the ISPRS COMMISSION VII Website at http://www.hegyi.com/isprs or Please Contact the Hungarian Secretariat at

Institute of Geodesy, Cartography and Remote Sensing

(FÖMI) Remote Sensing Centre. Attn.:

Peter. Winkler H-1149 Budapest Bosnyák tér 5, Hungary Phones: 36 1 363-6669, 36 1 252-7898, Fax: 36 1 252 8282, E-mail: peter.winkler@rsc.fomi.hu

or Hegyi Geo Technologies International Inc.

709-170 Laurier Ave. W., Ottawa Ont. K1P 5V5 Tel: +1 613 237 8055,

Fax: +36 1 202-6458, E-mail: tnemeth@hegyi.com Department of Electrical Engineering

The Ohio State University

452 Dreese Lab

2015 Neil Avenue

Columbus, OH 43210-1247

USA

Tel: +1 614 292-1757 Fax: +1 614 292-7596

E-mail: kim@ee.eng.ohio-state.edu

Administrative Secretary:

Ayman HABIB

Department of Civil and Environmental Engineering and

Geodetic Science

The Ohio State University

470 Hitchcock Hall

2070 Neil Avenue

Columbus, OH 43210-1247

USA

Tel: +1 614 292-6918 Fax: +1 614 292-2957 E-mail: habib.1@osu.edu

COMMISSION III - TERMS OF REFERENCE:

- Algorithms for geometric determination and analysis of photogrammetric data
- Feature extraction from multi-sensor, multi-resolution, multi-temporal imagery
- Image understanding
- Integrated sensor orientation
- Image sequence analysis
- Algorithms for digital photogrammetric systems and their GIS integration
- GIS concepts, with particular emphasis on integration of image data
- Merging theories from remote sensing and computer vision to interpret multi-sensor, multi-spectral and multi-resolution imagery
- Quality control, verification and performance measures of algorithms
- Theory and algorithms for synthetic aperture radar

WG III/1.- INTEGRATED SENSOR CALIBRATION AND ORIENTATION

Chair:

Peggy AGOURIS

Dept. of Spatial Information Engineering

University of Maine

5711 Boardman Hall #348

Orono, ME 04469-5711

USA

Tel: +1 207 581-2180

Fax: +1 207 581-2206

E-mail: peggy@spatial.maine.edu

Co-Chair:

Ismael COLOMINA i Fosch

Institut Cartografic de Catalunya

Parc de Montjuic

08038 Barcelona

SPAIN

Tel: +34-3-425 2900

Fax: +34-3-426 7442

E-mail: ismael@icc.es

Secretary:

Anthony STEFANIDIS

Dept. of Spatial Information Engineering

University of Maine

5711 Boardman Hall #348

Orono, ME 04469-5711

USA

Tel: +1 207 581-2127

Fax: +1 207 581-2206

E-mail: tony@spatial.maine.edu

WG III/1.- TERMS OF REFERENCE:

- Single- and multi-sensor system calibration
- Automatic sensor orientation using GPS and INS information, and digital image processing techniques
- Automatic aerial triangulation
- Combination of sensor orientation and calibration algorithms with 3D scene reconstruction algorithms
- Multi-sensor information integration, e.g. aerial and satellite imagery, radar data, multi-spectral imagery, in conjunction with WG III/2

WG III/2.- ALGORITHMS FOR SURFACE RECONSTRUCTION

Chair:

Amnon KRUPNIK

Department of Civil Engineering

Technion - Israel Institute of Technology

Haifa, 32000

ISRAEL

Tel: +972-4-8292661

Fax: +972-4-8234757

rax: +9/2-4-6254/5/

E-mail: krupnik@tx.technion.ac.il

Co-Chair:

Charles TOTH

Center for Mapping

The Ohio State University

1216 Kinnear Road

Columbus, OH 43212

USA

Tel: +1 614 292-7681

Fax: +1 614 292-8062

E-mail: toth@ra.cfm.ohio-state.edu

Secretary:

Maxim FRADKIN

HIGHLIGHTS ISPRS

Technion-Israel Institute of Technology Department of Civil Engineering Haifa 32000 ISRAEL

Tel: +972-4-8292660 Fax: +972-4-8234757

E-mail: fradkin@tx.technion.ac.il

WG III/2.- TERMS OF REFERENCE:

- Algorithms for surface reconstruction from different cues, such as stereo, shading, shadows, texture, and spectral properties
- Integration of information from different sources, including aerial and satellite imagery, radar data, range data, multiple images, and GIS data
- Automatic verification and quality control of reconstructed surfaces
- Interrelations between matching and interpolation
- Role of surface reconstruction in automatic scene analysis

WG III/3.- FEATURE EXTRACTION AND GROUPING

Chair:

Heinrich EBNER
Chair for Photogrammetry
and Remote Sensing
Technical University Munich
D-80290 Munich,
GERMANY

Tel: +49-89-2892 2671 Fax: +49-89-280 9573

E-mail: ebn@photo.verm.tu-muenchen.de

Co-Chair:

Ram NEVATIA
Institute for Robotics and Intelligent Systems
University of Southern California
Los Angeles, CA 90089-0273
USA

Tel: +1-213-740-6428 Fax: +1-213-740-7877 E-mail: nevatia@iris.usc.edu

Secretary:

Helmut MAYER Chair for Photogrammetry and Remote Sensing Technical University Munich D-80290 Munich GERMANY

Tel: +49-89-2892-2688 Fax: +49-89-2809573

E-mail: helmut@photo.verm.tu-muenchen.de

WG III/3.- TERMS OF REFERENCE:

 Segmentation of images into meaningful features, such as points, edges, and regions

- Investigation of the impact of geometric and radiometric image formation on image segmentation
- Aggregation of features by iterated grouping methods
- Verification of global consistencies by optimization techniques
- Investigation of the potential of performing grouping processes in 3D under special consideration of object space constraints, precision and reliability
- Evaluation of the performance of feature extraction and grouping algorithms in cooperation with similar efforts in computer vision

WG III/4.- IMAGE UNDERSTANDING/ OBJECT RECOGNITION

Chair:

Wolfgang ECKSTEIN
Institute of Computer Science
Munich University of Technology
Orleanstr. 34
D-81667 Munich
GERMANY

Tel: +49 89 4809 5117 Fax: +49 89 4809 5203

E-mail: eckstein@informatik.tu-muenchen.de

Co-Chair:

Eberhard GUELCH Institute of Photogrammetry University Bonn Nussallee 15 D-53115 Bonn GERMANY Tel: +49-228-732904

Fax: +49 228 732712 E-mail: ebs@ipb.uni-bonn.de

Secretary:

Carsten STEGER
Institute of Computer Science
Munich University of Technology
Orleanstr. 34
D-81667 Munich
GERMANY

Tel: +49 89 4809 5211 Fax: +49 89 4809 5203

E-mail: stegerc@informatik.tu-muenchen.de

WG III/4.- TERMS OF REFERENCE:

- Theoretical/conceptual investigations in 3D object recognition and image understanding
- Spatial modelling of human-built and natural objects like buildings, roads, or vegetation (geometric modelling, semantic modelling)
- Theory and algorithms for automation of 3D object recognition and object extraction
- Knowledge engineering with emphasis on knowledge encapsulation, knowledge representation and manipulation

- Integration of multiple sources (DTM, GIS, colour, etc.) in cooperation with WG III/5
- Performance characterization of algorithms (quality control, test procedures) jointly with WG III/3

WG III/5,- REMOTE SENSING AND VISION THEORIES FOR AUTOMATIC SCENE INTERPRETATION

Chair:

DeLiang WANG Department of Computer and Information Science The Ohio State University 2015 Neil Avenue Columbus OH 43210-1277 USA

Tel: +1 614 292 6827 Fax: +1 614-292-2911

E-mail: dwang@cis.ohio-state.edu

Co-Chair:

Beata CSATHO Byrd Polar Research Center The Ohio State University 108 Scott Hall 1090 Carmack Road Columbus, OH 43210 **USA**

Tel: +1 614 292-6641 Fax: +1 614 292-4697

E-mail: csatho@ohglas.mps.ohio-state.edu

Secretary:

Erzsebet MERENYI Department of Planetary Sciences and Lunar and Planetary Laboratory University of Arizona PO Box 210092 Tucson, Arizona 85721-0092 **USA**

Tel: +1 520 621 4073 Fax: +1 520 621 4933

E-mail: erzsebet@pirl.lpl.arizona.edu

WG III/5.- TERMS OF REFERENCE:

- Merging theories from remote sensing (classification) and computer vision for Object Recognition/Image Understanding (OR/IU), to analyze and interpret multi-spectral, multi-sensor imagery
- Exploration of the potential of scale space theory on multi-spectral and hyper-spectral imagery; extending the theory by including the spectrum
- Combination of modelling efforts of real world objects in GIS, digital photogrammetry and computer vision
- Investigation of the possibility of constraining the 3D image understanding and object recognition problem by GIS information, in cooperation with IC WG IV/ III.2 and WG VII/4

WG III/6.- THEORY AND ALGORITHMS FOR SAR

Chair:

Laurent POLIDORI Aerospatiale 100 bld du Midi F-06322 Cannes La Bocca Cedex **FRANCE**

Tel: +33 492 92 78 86 Fax: +33 492 92 76 60

E-mail: laurent.polidori@cannes.aerospatiale.fr

Co-Chair:

Soren MADSEN **Electromagnetics Institute** Technical University Denmark DK-2800 Lyngby DENMARK Tel: +45 25 3846

Fax: +45 93 1634 E-mail: snm@emi.dtu.dk

WG III/6.- TERMS OF REFERENCE:

- Theory and algorithms for SAR, particularly for interferometry and feature extraction
- Establishment of state-of-the art radar mapping
- Geometric relationships in processing and interpreting SAR data
- Quality control aspects of radar images and derived products, such as radar maps and DTMs

COMMISSION IV: MAPPING AND GEOGRAPHIC INFORMATION SYSTEMS

President:

Dieter FRITSCH Institute of Photogrammetry University of Stuttgart Keplerstrasse 11



D-70174 Stuttgart **GERMANY**

Tel: +49 711 121 3386 Fax: +49 711 121 3297

E-mail: Dieter.Fritsch@ifp.uni-stuttgart.de

HIGHLIGHTS ISPRS

Technical Secretary:

Monika SESTER

Institute of Photogrammetry

University of Stuttgart

Keplerstrasse 11

D-70174 Stuttgart

GERMANY

Tel. +49 711 121 3384 Fax: +49 711 121 3297

E-mail: Monika.Sester@ifp.uni-stuttgart.de

Administrative Secretary:

Markus ENGLICH

Institute of Photogrammetry

University of Stuttgart

GERMANY

Tel. +49 711 121 3385 Fax: +49 711 121 3297

E-mail: Markus.Englich@ifp.uni-stuttgart.de

COMMISSION IV.- TERMS OF REFERENCE

- Analogue and digital mapping procedures and products
- Revision of topographic maps and map databases
- Data acquisition, data processing, analysis of data and visual representation in GIS
- Application of GIS to land related record management (e.g. multipurpose cadastre and utility mapping) and decision making tasks
- Radar and planetary mapping
- Digital terrain models
- Conceptual and logical spatial data modelling for storage and retrieval in spatial data bases

INTER-COMMISSION (IC) WG IV/III.1.- GIS FUNDAMENTALS AND SPATIAL DATA BASES

Chair:

Martien MOLENAAR

International Institute for Aerospace and Earth Sciences

Hengelosestraat, PO BOX 6

7500 AA Enschede

THE NETHERLANDS

Tel: 0031 4874 444 Fax: 0031 4874 335

E-mail: molenaar@ITC.NL

Co-Chair:

Y.C LEE

Department of Land Surveying and Informatics

The Hong Kong Polytechnic University

Hung Hom

Kowloon, HONG KONG

Tel: +852 2766 5968 Fax: +852 2330 2994

E-mail: lsyclee@polyu.edu.hk

IC WG IV/III.1.- TERMS OF REFERENCE:

- Conceptual GIS data modelling with regard to vector, raster and attribute data structures, including 3D aspects
- Multiscale representations of spatial data to investigate aggregation and generalisation techniques
- Integration of uncertainty measures in spatial data structures
- Investigation of kinematic and dynamic spatial data structures to manage spatio-temporal phenomena in GIS
- Development of hybrid data structures to integrate vector data, raster data and imagery of all kinds

INTER-COMMISSION (IC) WG IV/III.2.- INTEGRATION OF IMAGE ANALYSIS AND GIS

Chair:

Emmanuel BALTSAVIAS

Institute of Geodesy and Photogrammetry

ETH- Hönggerberg

CH - 8093 Zürich

SWITZERLAND

Tel: +41 1 633 3042 Fax: +41 1 633 1101

E-mail: manos@geod.ethz.ch

Co-Chair:

Michael HAHN

Until June 1997

Space Centre for Satellite Navigation

Queensland University of Technology

GPO Box 2434

Brisbane, QLD 4001

AUSTRALIA

Tel. +617 386 42458

Fax +61 7 386 41361

E-mail: m.hahn@qut.edu.au

From July 1997

Institute of Photogrammetry

University of Stuttgart

Keplerstr. 11

D-70174 Stuttgart

GERMANY

Tel +49 711 121 3386

Fax +49 711 121 3297

E-mail: Michael.Hahn@ifp.uni-stuttgart.de

Secretary:

Dirk STALLMANN
Institute of Photogrammetry
University of Stuttgart
Keplerstrasse 11
D-70174 Stuttgart
GERMANY

Tel: +49 711 121 3387 Fax: +49 711 121 3297

Email: Dirk.Stallmann@ifp.uni-stuttgart.de

IC WG IV/III.2.- TERMS OF REFERENCE:

- Use of GIS data and models to support image analysis
- Matching of image features and GIS objects for change detection and database revision
- Reconciliation of object modelling used in image analysis and GIS
- Investigation and development of techniques for fusion of geocoded multi-sensor data
- Use of image analysis techniques for extracting height information for 2D geo-databases
- Integration of image analysis techniques with GIS for querying, analysis and representation of spatial data
- Treatment of uncertainties, generalisation, and scale and temporal differences of GIS and image derived data

WG IV/1.- DATABASE DESIGN AND SPATIAL DATA ACCESS

Chair:

Lutz PLUEMER
Institute für Informatik III
Universität Bonn
Römerstrasse 164
D-53117 Bonn
GERMANY

Tel: +49 228 734 538 Fax: +49 228 734 382

E-mail: lutz@uran.informatik.uni-bonn.de

Co-Chair:

Max EGENHOFER

National Center for Geographic Information & Analysis (NCGIA)

Boardman Hall University of Maine

0 100 04460 651

Orono, ME 04469 - 5711

USA

Tel: +1 207 581 2114 Fax: +1 207 581 2206

E-mail: max@spatial.maine.edu

WG IV/1.- TERMS OF REFERENCE:

- Logical GIS data modelling for mapping of conceptual spatial data structures
- Investigation into the suitability of relational database management systems (RDBMS) for storage and retrieval of vector data, raster data, imagery and attributes
- Use of structured query languages for retrieval of georeferenced data with special emphasis on recent developments such as SQL3 and GeoSQL
- Storage and retrieval of imagery in standard database systems
- Investigations into the potential of object oriented database systems and object oriented modelling techniques
- Use of distributed heterogeneous spatial databases to link digital topographic data and imagery (eg Open GIS)

WG IV/2.- DIGITAL TERRAIN MODELS, ORTHOIMAGES AND 3D GIS

Chair:

Roy WELCH

Center for Remote Sensing and Mapping Science (CRMS) The University of Georgia

Athens, GA 30602 - 2503

USA

Tel: +1 706 542 2359 Fax: +1 706 542 2358

E-mail: gvickery@risc.crms.uga.edu



Co-Chair:

Klaus TEMPFLI

International Institute for Aerospace and Earth Sciences

(ITC)

Hengelosestraat

PO BOX 6

7500 AA Enschede

THE NETHERLANDS

Tel. +31 53 4874 444

Fax +31 53 4874 335

E-mail: Tempfli@ITC.nl

Secretary:

Marguerite REMILLARD

Center for Remote Sensing and Mapping Science (CRMS)

The University of Georgia Athens, GA 30602 - 2503

USA

Tel. +1 706 542 2379

Fax +1 706 542 2358

E-mail: rite@risc.crms.uga.edu



HIGHLIGHTS ISPRS

WG IV/2.- TERMS OF REFERENCE:

- Use of DTM data sets for regional, national, and global modelling
- Applications of DTMs for topographic and thematic mapping, terrain visualisation and ortho-image generation
- Investigations into 3D digital surface modelling (DSM) techniques
- Integration of DTMs and ortho-images in GIS
- Applications of 3D modelling and 3D visualisation
- Investigations into suitable data structures for 3D GIS

WG IV/3.- TEMPORAL ASPECTS AND TOPOGRAPHIC DATABASE MAINTENANCE

Chair:

Jun CHEN
Deputy Director
National Geomatics Center of China
No. 1, Baishengcun, Zhizuyan
100044, Beijing
P.R. CHINA

Fax: +81 10 6842 4101 E-mail: jchen@gps.ceis.go.cn

Co-Chair:

Fabio CROSILLA
Istituto di Urbanistica et Pianificatione
Universita degli Studi di Udine
Via Larga, 42
I - 33100 Udine
ITALY

Tel: +39 432 504128 Fax: +39 432 294928

E-mail: crosilla@dgt.uniud.it

WG IV/3.- TERMS OF REFERENCE:

- Documentation of the status of world mapping, and requirements for maps and database revision techniques
- GIS data homogenisation using statistical and image matching techniques for database maintenance
- Implementation of kinematic and dynamic spatial data structures for historical management in GIS
- Investigations for improving methodologies of change detection of cultural details and natural features, using aerial photographs, satellite images and other data sources
- Techniques for the revision of maps and GIS databases, including superimposition of maps and images, and the automated detection, extraction and classification of new features

WG IV/4.- MAPPING POTENTIAL OF HIGH RESOLUTION SATELLITE IMAGERY

Chair:

Gottfried KONECNY
Institute of Photogrammetry
and Engineering Surveys
University of Hannover
Nienburger Str. 1
D-30162 Hannover
GERMANY

Tel: +49 511 762 2481 Fax: +49 511 762 2483

E-mail: gko@ipi.uni-hannover.de



Donald LIGHT
Eastman Kodak Company
900 Lee, Bldg. 642
Rochester, New York 14652-4134
USA

Tel: +1 716 588 3311 Fax: +1 716 588 3306

WG IV/4 .- TERMS OF REFERENCE:

- Status and technical definition of high resolution satellite systems for topographic and thematic mapping
- Mapping potential of existing high resolution satellite imagery
- Accuracy and information requirements for topographic and thematic maps, and for GIS databases, generated from high resolution satellite imagery
- Investigations into the synergy of simultaneously acquired stereoscopic and multi-spectral satellite image data

WG IV/5.- EXTRATERRESTRIAL MAPPING

Chair:

Jan-Peter MULLER
University College London
Department of Photogramm

Department of Photogrammetry and Surveying

Gower Street

London WC1E 6BT UNITED KINGDOM Tel: +44 171 380 7227

Fax: +44 171 380 0453

E-mail: jpmuller@ps.ucl.ac.uk

Co-Chair:

Randy KIRK

US Geological Survey 2255 N. Gemini Drive

Flagstaff, AZ 86001

USA

Tel: +1 602 556 7015 Fax: +1 602 556 7014

E-mail: RKIRK@iflag2.wr.usgs.gov

Secretary:

Karl MITCHELL

Planetary Science Research Group Environmetal Science Division Institute of Environmental and Biological Sciences Lancaster University Ellel, Lancaster LA1 4YQ UNITED KINGDOM

Tel: +44 1524 593975 Fax: +44 1524 593985

E-mail: k.l.mitchell@lancaster.ac.uk

WG IV/5.- TERMS OF REFERENCE:

- Status and technical definitions of satellite systems for extraterrestrial mapping
- Documentation of data sources, mapping techniques and products, of current and future activities in extraterrestrial mapping
- Development of new techniques for data acquisition and extraterrestrial mapping

WG IV/6.- GLOBAL DATABASES SUPPORTING ENVIRONMENTAL MONITORING

Chair:

Ryutaro TATEISHI

Chiba University

Center for Environmental Remote Sensing

1-33 Yayoi - cho Inage - ku

Chiba 263

JAPAN

Tel. +81-43-290-3850 Fax: +81-43-290-3857

Email: tateishi@rsirc.cr.chiba-u.ac.ip

Co-Chair:

David HASTINGS NOAA National Geophysical Data Center 325 Broadway Boulder CO 80306

USA

Tel. +1-303-497-6729 Fax: +1-303-497-6513

Email: dhastings@ngdc.noaa.gov

WG IV/6.- TERMS OF REFERENCE:

- Global databases for mapping and monitoring natural resources and the environment, with special emphasis on availability and quality
- Establishment of comprehensive metadata for availability on the Internet and the World Wide Web
- Development of mapping and modelling techniques appropriate for environmental applications
- Stimulation of cooperation between international and national organisations involved in resource management and inventory, in cooperation with WG VII/5

COMMISSION V: CLOSE-RANGE TECHNIQUES AND MACHINE VISION

President:

Hirofumi CHIKATSU Tokyo Denki University Department of Civil Engineering Hatoyama, Saitama, 350-03 JAPAN

Tel: +81-492-96-2911 Fax: +81-492-96-6501

E-mail: chikatsu@g.dendai.ac.jp

Secretary:

Eihan SHIMIZU University of Tokyo Department of Civil Engineering Bunkyo-ku, Tokyo,113 JAPAN

Tel: +81-3-3812-2111





Fax: +81-3-5689-7290

E-mail: shimizu@planner.t.u-tokyo.ac.jp

COMMISSION V.- TERMS OF REFERENCE

- Close-range and microrange measurements
- Recording and monitoring of objects in motion and under deformation
- Optical and integrated close-range sensor systems
- Digital systems and time constrained solutions in close-range applications
- Image analysis and image synthesis algorithms in close-range applications
- Object related processing techniques in automatic, semiautomatic and manual mode in close-range applications
- Modelling for visualization and virtual reality (VR)
- Interface of CAD/CAM and information systems with close-range measurement systems

WG V/1.- CLOSE-RANGE IMAGING AND METROLOGY

Chair:

Clive FRASER University of Melbourne Department of Geomatics Parkville VIC 3052 AUSTRALIA

Tel: +61-3 9344 6806 Fax: +61-3 9347 2916

E-mail: c.fraser@engineering.unimelb.edu.au

Co-Chair:

Horst BEYER **IMETRIC SA** Technopole CH-2900 Porrentruy **SWITZERLAND** Tel: +41-32 465 9365

Fax: +41-32 465 9360

E-mail: imetric@dial.eunet.ch



WG V/1.- TERMS OF REFERENCE

- Off-line and on-line systems for metrology
- Development of digital imaging systems
- Sensor and system calibration
- Mathematical models and algorithms for vision metrology
- System performance evaluation
- New areas of application for vision metrology

WG V/2.-INTEGRATION OF PHOTOGRAMMETRIC SYSTEMS WITH CAD/CAM

Chair:

Juergen PEIPE Bundeswehr University, Munich Institute for Photogrammetry and Cartography D-85577 Neubiberg **GERMANY**

Tel: +49-89-6004-3454

E-mail: j-k.peipe@unibw-muenchen.de

Fax: +49-89-6004-4090

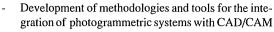
Co-Chair: Scott MASON University of Cape Town Department of Surveying and Geodetic Engineering ZA-Rondebosch 7700

SOUTH AFRICA Tel: +27-21-650-3574 Fax: +27-21-650-3572

E-mail: mason@engfac.uct.ac.za

WG V/2.- TERMS OF REFERENCE

Survey of existing CAD/CAM systems (functionality, data formats etc)



- Development of CAD/CAM based object-oriented measurement procedures
- The transfer of photogrammetric technology to the industrial design, engineering and manufacturing sector

WG V/3.- SCENE MODELLING FOR VISUALIZATION AND VIRTUAL REALITY

Chair:

Sabry EL-HAKIM National Research Council Institute for Information Technology Ottawa, Ontario K1A 0R6 CANADA

Tel: +1-613 991 6381 Fax: +1-613 952 0215 E-mail: Elhakim@iit.nrc.ca



Wolfgang FÖRSTNER University Bonn Institut fur Photogrammetrie Nussallee 15 D-53115 Bonn **GERMANY**

Tel: +49-228 7327 13/14 Fax: +49-228 7327 12 E-mail: wf@ipb.uni-bonn.de

WG V/3.- TERMS OF REFERENCE:

- Creation of accurate virtual reality (VR) models from real scenes and objects
- Integration of VR models and tools with close-range photogrammetry
- Improvement of performance aspects of close-range photogrammetry, such as speed and automation
- Sensor fusion for complete model creation
- Seeking new VR applications requiring high precision 3-D models based on photogrammetric techniques

WG V/4.- HUMAN MOTION AND MEDICAL IMAGE ANALYSIS

Chair:

Thomas LEEMANN Institute of Biomedical Engineering and Medical Informatics ETH Zurich Gloriastrasse 35 CH-8092, Zürich **SWITZERLAND**

Tel: +41-1 632 4565 Fax: +41-1 632 1193

E-mail: tommy@biomed.ee.ethz.ch





ISPRS

Co-Chair:

Masako TSURUOKA Murai Laboratory, Institute of Industrial Science University of Tokyo 7-22 -1 Roppongi, Minato-ku, Tokyo 106 **JAPAN**

Tel: +81-3-3402-6231 Fax: +81-3-3479-2762

E-mail: masako@shunji.iis.u-tokyo.ac.jp

WG V/4.- TERMS OF REFERENCE:

- Development of medical real-time imaging systems
- Dynamic analysis of human motion
- 3D medical imaging for anthropometry
- 3D representation and visualization
- Fostering cooperation between photogrammetry and medicine committee

WG V/5.- WORLD CULTURAL HERITAGE

Chair:

Petros PATIAS Department of Cadastre, Photogrammetry & Cartography The Aristotle University of Thessaloniki Univ. Box. 473 GR-54006 Thessaloniki **GREECE**

Tel: +30-31 996 116 Fax: +30-31 996 116

E-Mail: patias@olymp.ccf.auth.gr

Co-Chair:


Wenhao FENG School of Remote Sensing and Information Engineering Wuhan Technical University of Surveying and Mapping 39 Louyu Road, Wuhan,430070

Fax: +86-27 786 5973

P. R. CHINA Tel: +86-27 787 8317

WG V/5.- TERMS OF REFERENCE

- Application of photogrammetry and spatial information system technology to the recording, mapping and visualization of structures and items of the World Cultural Heritage
- Incorporation of innovative technologies for data acquisition, data processing, information management, development of new products, and visualization
- Development of low-cost digital systems for the recording and documentation of the World Cultural Heritage
- Fostering close cooperation with national and international groups



Active promotion of the use of digital photogrammetric recording methodologies and products

INTER-COMMISSION (IC) WG V/III.- IMAGE SEQUENCE ANALYSIS

Chair:

Hans-Gerd MAAS Institute of Geodesy and Photogrammetry Swiss Federal Institute of Technology ETH - Hoenggerberg

CH - 8093 Zürich SWITZERLAND Tel: +41-1 633 3058

Fax: +41-1 633 1101 E-mail: gerd@geod.ethz.ch

Co-Chair:

Osamu MURAKAMI CORE Corp 3-4-15-903 Mita, Minato-ku Tokyo,108 **JAPAN**

Tel: +81-3 3456 1911 Fax: +81-3 3453 4167

E-mail: osam-mu@mxh.meshnet.or.jp



IC WG V/III.- TERMS OF REFERENCE

- Matching strategies in image sequences
- Algorithmic aspects of the combination of stereo imagery and tracking
- Error modelling and propagation of uncertainty
- Construction and representation of local spatial data
- Spatial data interpretation for motion planning
- Devices for image sequence acquisition and storage
- Realtime image sequence processing hardware
- Fusion of multi-sensor information

COMMISSION V - SPECIAL INTEREST WORKING GROUP ON "ANIMATION"

Chair:

Armin GRUEN Institute of Geodesy and Photogrammetry Swiss Federal Institute of Technology

ETH - Hoenggerberg CH - 8093 Zürich **SWITZERLAND**

Tel: +41-1-633-3038 Fax: +41-1-633-1101

E-mail: agruen@geod.ethz.ch

Co-Chair:

Shunji MURAI University of Tokyo Institute of Industrial Science 7-22 -1 Roppongi, Minato-ku Tokyo 106 JAPAN





Tel: +81-3-3402-6231 Fax: +81-3-3479-2762

E-mail: murai@shunji.iis.u-tokyo.ac.jp

Since May '97 to April '99:

Chair Professor,

Space Technology Application and Research, STAR Program, Asian Institute of Technology. P.O.Box 4, Klong Luang, Pathumthani 12120 THAILAND.

Tel: +66-2-524.5599, Fax: +66-2-524.6147 E-mail: chiwa@shunii.iis.u-tokvo.ac.ip

SPECIAL INTEREST WORKING GROUP ON "ANIMATION" - TERMS OF REFERENCE:

- Encouragement of collaboration with the computer animation community for the exchange of knowledge, techniques and applications
- Exchange of technology and application oriented knowledge through active participation in each other's conferences
- Promotion of application-specific technology through cooperation with related ISPRS WGs

COMMISSION VI: EDUCATION AND COMMUNICATIONS

President:

Klaas J. VILLANUEVA Jurusan Teknik Geodesi FTSP Institut Teknologi Bandung Jalan Ganesha 10 Bandung 40132 **INDONESIA**

Tel: +62-22-250-1116 Fax: +62-22-250-1116

Tel/Fax: (home) +62-22-2504679 E-mail: klaas@melsa.net.id

Scientific Secretary:

Riadika MASTRA BAKOSURTANAL (National Mapping of Indonesia) Jalan Raya Jakarta - Bogor Km 46 PO BOX 46/CBI Cibinong **INDONESIA**

Tel./Fax: +62-21-8292101

Communication Secretary:

Fahmi AMHAR BAKOSURTANAL PO BOX 46/CBI Cibinong

Tel./Fax: +62-21-8292101

Development and dissemination of standards with ISO and other standards organizations

WG VI/1.- EDUCATION

Chair:

Tania Maria SAUSEN Instituto Nacional de Pesquisas Espaciais (INPE) Divisao de Sensoriamento Remoto Av. dos Astronautas, 1758 -Jardim da Granja 12227-010 Sao Jose dos Campos, SP, **BRAZIL**

Tel: +55 12 345 6862 Fax: +55 12 345 6870/6460 E-mail: tania@ltid.inpe.br

Co-Chair:

Walter SCHUHR Technical University of Magdeburg Faculty for Civil Engineering Department for Geomatics Brandenburger Str.9 D 39104 Magdeburg **GERMANY**

Tel: +49 391 67 16 213 Fax: +49 391 67 16 212

E-mail: walter.schuhr@bauwesen.fmagdeburg.de

WG VI/1.- TERMS OF REFERENCE:

- Identification and promotion of educational and training opportunities, taking account of regional needs
- Promotion and organization of multi-lingual and multi-media educational material
- Identification of channels for international technical cooperation in education

Jalan Raya Jakarta - Bogor Km 46 **INDONESIA**

COMMISSION VI.- TERMS OF REFERENCE

- Promotion of education and training in photogrammetry, remote sensing, GIS and related sciences
- Development of computer assisted teaching and training; support and coordination with regional activities through development of courses and course materials

- Development of guidelines for curricula for undergraduate education

WG VI/2.- COMPUTER ASSISTED TEACHING

Chair:

Kohei CHO Tokai University Research & Information Center 2-28-4 Tomigaya, Shibuya-ku Tokyo 151

JAPAN

Tel: +81 3 3481-0611 Fax: +81 3 3481-0610

E-mail: kcho@keyaki.cc.u-tokai.ac.jp

Co-Chair:

Joachim K. HÖHLE
Aalborg University
Department of Development and Planning
Fibigerstraede 11, DK 9220 Aalborg
DENMARK

Tel: +45 98 15 85 22 Fax: +45 98 15 65 41 E-mail: jh@i4.auc.dk

WG VI/2.- TERMS OF REFERENCE

- Collection, analysis, dissemination and promotion of materials, software and data (hard copy and/or soft copy) for computer assisted teaching
- Investigation of the role of computer assisted teaching in modern education and training

WG VI/3.- INTERNATIONAL COOPERATION AND TECHNOLOGY TRANSFER

Chair:

Luigi MUSSIO D.I.I.A.R. - Politecnico di Milano Piazza Leonardo da Vinci, 32 20133 Milan ITALY

Tel: +39-2-2399 6501 Fax: +39-2-2399 6530

E-mail: luigi@ipmtf2.topo.polimi.it

Co-Chair:

SLOVENIA

Mojca KOSMATIN
Institute of Geodesy, Cartography and Photogrammetry
Jamova 2
1000 Ljubljana

Tel: +386-61-1250672 Fax: +386-61-1250677

Secretary:

Bruno CRIPPA D.I.I.A.R. - Politecnico di Milano Piazza Leonardo da Vinci, 32 20133 Milan ITALY

Tel: +39-2-2399 6501 Fax: +39-2-2399 6530

E-mail: Bruno@ipmtf4.topo.polimi.it

WG VI/3.- TERMS OF REFERENCE:

- Foster relationships between Regional Member organisations and the relevant WGs
- Development of connections with international organisations to urge the wider promotion and use of photogrammetry, remote sensing and GIS
- Promotion of the general understanding of our profession and improvement of public relations for our discipline

WG VI/4 .- INTERNET RESOURCES AND SPATIAL DATA SHARING

Chair:

Tuan-chih CHEN 13-1, Lane 12, Yen-Ping Road TAOYUAN 330, TAIWAN Tel: + 886-3-362-5089

Fax: +886-2-754-2733 E-mail: profchen@linux.cjctc.edu.tw or profchen@cc.cjctc.edu.tw

Co-Chair:

John FELKNER Harvard University Graduate School of Design 48 Quincy Street Cambridge, MA 02138 USA

Tel: +1 617 493-4883 (home) Fax: +1 617 495-2943

E-mail: gsd97jjf@gsd.harvard.edu

WG VI/4.- TERMS OF REFERENCE:

- Promotion of standards and efficient design of information rich homepages, including Member Reports
- Identification and reporting of sources of geospatial data, and forms of storage and accessibility
- Promotion of spatial data sharing
- Identification and recommendation of guidelines for spatial data standards and sharing policy

COMMISSION VII: RESOURCE AND ENVIRONMENTAL MONITORING

President:

Gabor REMETEY-FÜLÖPP Department of Lands and Mapping, Ministry of Agriculture (Location: Budapest V. Kossuth tér 11) H-1860 Budapest 55 P.O.Box 1 HUNGARY

Tel: +36 1 301 4052 Fax: +36 1 301 4691

E-mail: gabor.remetey@f-m.x400gw.itb.hu



Peter WINKLER FOMI Remote Sensing Centre 1149 Budapest XIV Bosnyak tér 5 HUNGARY

Tel: +36 1 163 6669 Fax:+36 1 202 6458

E-mail: 102615.3722@compuserve.com

or tnemeth@hegyi.com

Frank HEGYI Hegyi GeoTechnologies International Inc. 709-170 Laurier Ave.W., Ottawa Ont. K1P 5V5 CANADA

Tel: +1 613 237 8055 Fax: +36 1 202-6458

E-mail: 102615.3722@compuserve.com

COMMISSION VII.- TERMS OF REFERENCE:

- Methodology of visual image interpretation
- Methodology of computer-aided analysis of sensor data
- Spectral, spatial and temporal radiation properties of objects
- Environmental studies, resources inventories, and interpretative aspects of thematic mapping as applied in studies of vegetation, forestry, agriculture, soils, land and water use, geology, geomorphology, hydrology, oceanography, coastal zones, snow and ice, atmospheric sciences, archaeology, human settlements and engineering
- Integration of remote sensing and GIS techniques for the monitoring of resources and environment

WG VII/1.- FUNDAMENTAL PHYSICS AND MODELLING

Chair (until 1998):

Gerald GUYOT Unit de Bioclimatologie INRA Domaine St.Paul, Site Agroparc 84914 Avignon Cedex 9 FRANCE

Tel: +33 4 90 31 60 90 Fax: 33 4 90 89 98 10

E-mail: guyot@avignon.inra.fr



Co-Chair (until 1998), Chair (from 1998):

Karl STAENZ
Canada Centre for Remote Sensing
Geomatics Canada
588 Booth Street
Ottawa, Ontario K1A 0Y7
CANADA

Tel: +1-613 947 1250 Fax: +1-613 947 1383

E-mail: Karl.Staenz@CCRS.NRCan.gc.ca

Secretary (Co-Chair from 1998):

Jan CLEVERS

Wageningen Agricultural University
Department of Geographic Information Processing and Remote Sensing (GIRS)
Hesselink van Suchtelenweg 6
P.O.Box 339,

NL-6700 AH Wageningen THE NETHERLANDS Tel: +31 317 482 902

Fax: +31 317 484 643

E-mail: jan.clevers@staff.girs.wau.nl

Secretary (from 1998):

Phil TEILLET
Canada Centre for Remote Sensing
Geomatics Canada
588 Booth Street
Ottawa, Ontario K1A 0Y7
CANADA

Tel: +1-613 947 1250 Fax: +1-613 947 1383

E-mail: Karl.Staenz@CCRS.NRCan.gc.ca

WG VII/1.- TERMS OF REFERENCE:

- Physical measurements and modelling related to remote sensing
- Studies of spectral measurements and calibration at different spatial scales
- Standardisation and harmonisation of experimental methods and procedures in remote sensing
- Remote sensing of minor constituents of the atmosphere
- Spectral, spatial and temporal radiation and polarisation properties of objects

WG VII/2.- APPLICATION OF REMOTE SENSING AND GIS FOR SUSTAINABLE DEVELOPMENT

Chair: Dasika RAO

National Remote Sensing Agency
Department of Space, Government of India



Balanagar, Hyderabad 500 037

INDIA

Tel: +91-40-278360 Fax: +91-40-277210

E-mail: dpr@nrsa-hyd.globemail.com

Co-Chair:

Vernon SINGHROY Canada Centre for Remote Sensing Geomatics Canada 588 Booth Street Ottawa, Ontario K1A 0Y7 **CANADA**

Tel: +1-613 947 1215 Fax: +1-613 947 1385

E-mail: vern.singhroy@ccrs.nrcan.gc.ca

WG VII/2.- TERMS OF REFERENCE:

- Development of concepts for sustainability indicators
- Promotion of applications in environmental and natural resource management
- Monitoring and assessment of environmental hazards and disasters
- Monitoring environmental changes including socioeconomic factors

WG VII/3,- THEMATIC APPLICATIONS OF HIGH SPATIAL RESOLUTION SATELLITE IMAGERY

Chair:

Bruce FORSTER School of Geomatic Engineering The University of New South Wales Sydney NSW 2052 **AUSTRALIA**

Tel: +61 2 9 385 4172 Fax: +61 2 9 313 7493

E-mail: b.forster@unsw.edu.au

Co-Chair:

Tina CARY **EOSAT** 4300 Forbes Boulevard Lanham MD 20706-9954 USA

Tel: +1 301 552 0546 Fax: +1 301 794 4243 E-mail: cary@eosat.com

WG VII/3.- TERMS OF REFERENCE:

- Data integration for urban planning and management
- Applications for improved rural management, including precision farming
- Support of local environmental impact studies



WG VII/4.- COMPUTER ASSISTED IMAGE INTERPRETATION AND ANALYSIS

Chair:

Barbara KOCH

Albert-Ludwigs Univerität Freiburg 79098 Freiburg i.Br. Werderring 6

GERMANY

Tel: +49 761 203 3694

Fax: +49 761 203 3701 ferninfo@ruf.uni-freiburg.de

Co-Chair:

Alois SIEBER

EC JRC Institute for Space Research Unit of Advanced Techniques

21020 Ispra (Varese)

ITALY

Tel: +39 332 785 339

Fax: +39 332 785 468

E-mail: alois.sieber@jrc.it

WG VII/4.- TERMS OF REFERENCE:

- Integration of remote sensing with geospatial data
- Multi-spectral, multi-resolution, and multi-sensor data for image interpretation
- Knowledge encapsulation for purposes of automatic image analysis
- Investigation of performance of advanced classification techniques

WG VII/5.- GLOBAL MONITORING

Chair:

Shintaro GOTO **Environmental Information** Research Laboratory 7-1 Ohgigaoka Nonnoichi

E-mail: got@env.kanazawa-it.ac.jp

Co-Chair:

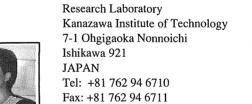
Mark IMHOFF NASA Goddard Space Flight Center

Biospheric Sciences Branch Code 923 Greenbelt MD 20771

USA

Tel: +1 301 286 5213 Fax: +1 301 286 0239

E-mail: mimhoff@ltpmail.gsfc.nasa.gov





Secretary:

Ake ROSENOVIST **Swedish Space Corporation** P. O. Box 4207 171 04 Solna **SWEDEN** Tel: +46-8-627 6200

Fax: +46-8-98 70 69 Email: ake@ssc.se



WG VII/5 TERMS OF REFERENCE:

- Identification of the remote sensing data requirements for models to support global change studies
- Seek affiliations with organisations and programs involved in global change studies such as the IGBP/ HDP (International Geosphere Biosphere Program/ Human Dimension Program) programs for: land use cover change (LUCC); biospheric aspects of the hydrological cycle (BAHC); global change and terrestrial ecosystems (GCTE); International global change atmospheric chemistry program (IGAC); global terrestrial observing system (GTOS); and global ocean observing system (GOOS)
- Modelling of global change processes from long term data and indicators
- Collaboration with WG IV/6 (Global Databases and Monitoring)

WG VII/6.- RADAR APPLICATIONS

Chair:

Tony MILNE Office of Postgraduate Studies The University of New South Wales Sydney NSW 2052 **AUSTRALIA**

Tel: +61 2 9 385 2731 Fax: +61 2 9 385 3733 Email: t.milne@unsw.edu.au

Co-Chair:

Jürg LICHTENEGGER **Exploitation Department** ESRIN, European Space Agency Via Galileo Galilei Casella Postale 64 00044 Frascati

ITALY

Tel: +39-6 9418 0626 Fax: +39-6 9418 0622

E-mail: juerg.lichtenegger@esrin.esa.it

WG VII/6.- TERMS OF REFERENCE:

Extension of the use of multi-wavelength and multipolarimetric radar data in investigations on earth surface characteristics and environmental analysis

- Provision of information on, and assessment of the suitability of, airborne and satellite radar systems for earth surface analysis
- Development of case studies of applications of radar data in: land cover classification; biomass estimation; forest inventory; wetland mapping; agricultural crop monitoring; urban analysis; and sea state conditions
- Provision of a network for collaboration between researchers involved in developing radar models from backscatter information, capable of predicting selected geophysical parameters such as soil moisture and biomass
- Investigation of the potential of applications of combined radar and optical data

WG VII/7.- NON-RENEWABLE RESOURCES AND GEOTECHNICAL APPLICATIONS

Chair:

Tsehaie WOLDAI

International Institute for AeroSpace Survey & Earth Sciences (ITC)

Hengelosestraat 99

7514 AE, Enschede

THE NETHERLANDS

Tel.: +31-53 4874279 Fax: +31-53 4874336

E-mail: woldai@itc.nl

Co-Chair:

James TARANIK Desert Research Institute 7010 Dandino Blvd. P.O.Box 60220 Reno, Nevada 89506-0220

USA

Tel: +1-702 673 7312 Fax: +1-702 673 7421

E-mail: jtaranik@maxey.dri.edu

WG VII/7.- TERMS OF REFERENCE:

- Application of remote sensing digital image processing and analysis techniques, to mineral and petroleum exploration, geotechnical and geological applications
- Use of high spectral resolution sensor data from aerial photography and satellite sensors for earth resource surveys, with special emphasis on mineral classification and geotechnical characterisation of rocks and soils
- Multi data integration, including geophysical images

REPORTS ON SPECIAL EVENTS OF INTEREST FOR ISPRS

REPORT ON 1997 OPEN MEETING ON HUMAN DIMENSIONS OF GLOBAL CHANGE RESEARCH COMMUNITY

12-14 JUNE 1997, LAXENBURG - AUSTRIA

This meeting is a follow-up of the First Open Meeting of the Human Dimensions of Global Change Research Community held at Duke University in 1995. It was sponsored by IIASA (International Institute for Applied Systems Analysis) in Laxenburg, Austria (about 15km from Vienna) and the Social Science Research Council (SSRC), together with a number of co-sponsors. The purpose of the meeting was to bring together the growing human dimensions research community to promote exchanges of information on current research, teaching and outreach, to encourage networking in this new field, and to attract social scientists, humanists, and others not previously involved in human dimensions work. While the meeting is not directly related to the scientific activities of ISPRS, several working groups of ISPRS have identified global change in their terms of reference. In addition, WG VII/5 arranged a session on remote sensing and a WG meeting during the conference. Unfortunately, none of the papers at the meeting were printed and hence there is no official record of the conference. However, there was a significant range of literature available at the meeting on various aspects of global change.

The conference brought together a diverse range of experts. Invited presentations included topics such as: impacts of the environment on health; attitudes and behaviour; industrial transportation/business and trade; integrated assessment; environmental governance; environmental security. Parallel sessions were held on these and other topics, including deforestation and regrowth in the Brazilian rain forest; socializing the pixels; remote sensing and GIS in support of HDP; and land use cover/change. These sessions included discus-

sions on the application of remote sensing, as well as field surveys, to determine the human land use dynamics, land cover dynamics, and regional and global modelling of the behaviour of people in the area. The Brazilian study revealed the characteristics of deforestation, and the factors that appear to lead to clearing of primary and secondary forest growth. Studies in other parts of the world investigated the patterns of land use from space images and related them to the sociological aspects of the population.

Developing relationships between the information being analysed by remote sensing and GIS experts and the sociological aspects of human behaviour in the region, is a new approach for experts in ISPRS who tend to concentrate on the technology of remote sensing. Benefits can be gained from closer cooperation between experts in these fields. It is hoped that ISPRS will be able to maintain contact with these scientists and develop a closer working relationship with them.

The ISPRS WG VII/5 meeting, organized by the WG Chair, Dr Shintaro Goto and Co-Chair Dr Marc Imhoff, involved presentations on the status of ISPRS and ISPRS Commission VII, remote sensing and GIS in support of HDP, development of global databases, and global land use studies.

REPORT OF THE FORTIETH SESSION OF U.N. COPUOS (COMMITTEE FOR THE PEACEFUL USES OF OUTER SPACE)

9-11 JUNE 1997, VIENNA - AUSTRIA

The UN Office for Outer Space Affairs (OOSA) is responsible for the operation of the Committee for the Peaceful Uses of Outer Space. COPUOS includes representatives of national UN members as well as observers. ISPRS has Observer status in COPUOS and is normally represented at the Science and Technical Subcommittee meeting of COPUOS in February of each year, and the Committee in June. A statement is always read by the ISPRS representative at both meetings.

On this occasion the statement, read by Secretary General Professor John Trinder, identified the following issues:

- The signing of a Memorandum of Understanding (MoU) between the Director of the Office of Outer Space Affairs (OOSA), Dr Jasentuliyana, and ISPRS President Fritz. In summary, the terms of the MoU commits both parties to:
- Promote and conduct activities of mutual interest to the UN Space Applications (UNSAP) of OOSA
- Jointly aim to sponsor an event annually
- Jointly coordinate schedules, events, topics and/or specialist needs in pre-planning related activities
- Jointly seek financial support and identify specialists and lecturers for UN led events which require photogrammetric, remote sensing and Geographic Information Systems expertise
- Have ISPRS incorporate formal opportunities within the framework of UNSAP to be included in the quadrennial ISPRS Congress and the relevant Quadrennial ISPRS Commission Symposia and Working Group activities
- Request ISPRS to provide scientific and technological expertise through reviews, evaluations and recommendations on space-related matters of remote sensing

There are no financial implications of this agreement for the UN or ISPRS. ISPRS welcomes the signing of this agreement, and will do all within its resources to ensure that the terms of the agreement are fulfilled.

- Recent developments in the Society, including the willingness of ISPRS to participate in education and training programs of the planned UNISPACE III conference in 1999.
- The support of ISPRS for a further conference in USA on spin-offs benefits of Space Exploration for developing countries.
- New scientific developments in remote sensing The discussions at the Fortieth Session of COPUOS included the following items:
- Ways and means of maintaining outer space for peaceful purposes

- The Report of the Scientific and Technical Subcommittee including: the significant list of workshops, training courses and seminars planned for 1997 in many countries around the world, under the auspices of the UN; matters relating to remote sensing of the Earth by satellites, including those related to developing countries; use of nuclear power sources in outer space; space debris; space transport systems; aspects of geostationary orbits; and space activities related to life sciences.
- · Report of the Legal Subcommittee
- Report of the Preparatory Committee for the UNISPACE III Conference

Since ISPRS has indicated its willingness to participate in this conference, it is relevant to provide further description of this conference.

UNISPACE III is a follow-up from the UNISPACE II Conference held in 1982. This conference will be held from 19 to 30 July 1999 in Vienna, Austria. The suggested theme of the conference is 'Space Benefits for Humanity in 21st Century'. Items that will be discussed at the conference include: enhancing the use of space-based information and communications technology in order to strengthen operational global observing systems to become more efficient for the 21st century; and promotion of a wider use of space technologies in the prevention and mitigation of the effects of natural and technological disasters and provision of relief, as well as the monitoring of the environment change at the global level. Background papers will be prepared on: the Earth and its environment in space; disaster prediction, warning and mitigation; management of Earth's resources; satellite navigation and location systems; space communications and applications; basic science and its benefits; commercial aspects of space exploration including spin-offs; information systems for research and applications; small satellite missions; education and training in space science and technology. Each background paper will cover economic and social benefits and relevant aspects of international cooperation. Regional meetings for UNISPACE III will be organised by the OOSA prior to UNISPACE III, to ensure that the objectives of the meeting will be achieved.

ISPRS has agreed to provide workshops and training sessions at the UNISPACE III Conference, and will be approaching experts in appropriate fields to contribute to these activities.

J. C. Trinder ISPRS Secretary General

REPORT OF THE 14TH U.N. REGIONAL CARTOGRAPHIC CONFERENCE IN ASIA AND PACIFIC

3-7 FEBRUARY 1997, BANGKOK, THAILAND

I attended the conference as the representative of ISPRS, which was invited as a Non Governmental Organization (NGO). About 160 experts from 30 countries from Asia and also western countries joined to present details of cartographic activities in each country and the NGOs, as well as to summarize recommendations of three committees on Land Resources and Environmental Management, Applied Technology, and Policy and Management.

I am pleased to report that ISPRS honorary member Professor Dr. Gottfried Konecny participated in the conference as an advisor of Germany, while several key persons in Asia, for example Dr. Paul Suharto, BAKOSURTANAL, Indonesia, Dr. Shaffert, National Cartographic Center, Iran, Mr. Kim, National Survey Department, Mr. Nonomura, Geographic Survey Institute, Japan also attended.

As a NGO member, I presented two papers, with coauthor ISPRS President Mr. Lawrence W. Fritz:

- Integration of 3S Technologies, Remote Sensing, GIS and GPS, presented verbally
- ISPRS Activities, distributed to the participants.
 The following presentations were of significant interest:
- China proposed a GPS geodetic control network for all of China and Asia.
- Japan proposed a world digital map of 1:1,000,000 scale or 1 Km grid interval, based on international cooperation, with sponsorship from the Japanese Government.
- Germany reported that digital photogrammetric technology is to be applied to stereoscopic satellite imagery such as MOMS, and US commercial satellite data of one meter resolution and other data.

 USA stressed the importance of data/information sharing based on an open data policy to promote international/national information infrastructure.

I believe that cartography cannot survive without the support of remote sensing, GIS and GPS, ie the so-called 3S technologies. Also the conventional disciplines such as surveying, cartography, photogrammetry, remote sensing etc should be integrated into geomatics or geoinformatics disciplines.

The following recommendations were proposed by three committees and agreed to with some corrections.

- Establishment of a foundation for spatial data infrastructure project.
- Promotion of a GPS geodetic network in Asia and Pacific.
- Maintenance of quality for digitized map data.
- Standardization of digital map database.
- Promotion of an earth map with the support of Japanese Government.
- Establishment of permanent committee on GIS infrastructure in Asia and Pacific.
- Participation of ASEAN FLAG at the UN Conference on Surveying and Mapping as an NGO.
- Participation of NGOs for development of cadastre survey.
- Integration of cadastre mapping and topographic mapping in a comprehensive spatial information infrastructure,

The next UN Regional Cartographic Conference in Asia and Pacific will be held in 2000, possibly in Philippines.

Shunji Murai ISPRS First Vice President

SIXTH "SYNERGY OF REMOTELY SENSED DATA" WORKSHOP

17-18 FEBRUARY 1997, ENSCHEDE, THE NETHERLANDS

The sixth and final 'Synergy of Remotely Sensed Data' Workshop took place at the International Institute for Aerospace Survey and Earth Sciences (ITC), Enschede, The Netherlands on the 17 and 18 of February 1997. It was coorganised by the European Commission's European Scientific Research Network on Synergy of Remotely Sensed Data, and the International Society for Photogrammetry and

Remote Sensing (ISPRS), Commission VII Working Group 7 - Non-Renewable Resources and Geotechnical Applications. More than twelve scientific papers were presented by the Synergy Network Members and more than 30 participants attended the full two day sessions. This final workshop was co-hosted by the International Society of Photogrammetry and Remote Sensing (ISPRS), Commis-

sion VII, Working Group 7 on Non Renewable Resources and Geotechnical Applications.

Prof. John Van Genderen, as Research Network Coordinator and as Chairman of the Workshop welcomed the participants and outlined the progress so far achieved by the European Scientific Research Network on "Synergy of Remotely Sensed Data". He also outlined the importance of the ISPRS commission VII, Working Group 7 in coorganizing the workshop. With his introductory message the workshop was open for various speakers.

As a first speaker, Christine Pohl discussed the influence of geometric distortions and correction of remotely sensed data on the results of pixel based digital image fusion in relation to map updating. A comparison of the geometric integrity of terrain-geocoded and radiometrically enhanced imagery from SPOT, ERS-1 and JERS-1 SAR data fused applying colour transformation techniques as well as statistical or arithmetical method was fully explained using the example of Sumatra in Indonesia. The result of the various techniques and image combinations applied were evaluated for their capability to overcome the cloud problem often faced in humid tropics and for updating Indonesian topographical maps at a scale of 1:100.000.

The current state of the research into the thermal modelling of underground coal fires in northern China was discussed by Craig Cassells. The extensive set of surface temperature and borehole temperature data acquired for two fires in Ningxia, China will be used to test the dip angle and spherical models and in the development of more sophisticated numerical models. His approach to the remote sensing based fire detection and modelling scheme was outlined.

A paper on the quality assessment of SAR Interferometric data was given during the Workshop by Rudiger Gens who discussed an error propagation model and data processing of SAR data. His talk focused on the registration of single look complex (SLC) images, formation of the interferogram, phase unwrapping and reconstruction of the digital elevation model. Rudiger Gens also explained his ongoing research on the use of coherence image for land use classification in the Flevoland area (The Netherlands); glacier movements in Antarctic Peninsula and gas exploration leading to land subsidence in Groningen (The Netherlands). His research in the comparison of different classification algorithms and synergistic use of coherence image with other data sets was also emphasised during his talk.

Thomas Kremmers and Barbara Koch's paper emphasized the capabilities of a time series of ten ERS-1.SAR.PRI images for forestry purposes under the Central European forestry conditions. Their work assessed the approach undertaken to obtain a synthetic RGB colour composite and class separability (between forested and non forested areas, different tree types and tree ages) using statistical analysis.

A paper on the analysis of wavelet-compressed ERS1-SAR-PRI imagery of tropical Guyana was given by Rob Verhoeven and Christoph Schneider. Their work was based on a subset of 1024 by 1024 pixels of the SAR data. Compression ratio from 4 to 64 has been applied to the data. Their research shows, even after compressing the image at a rate of 32, most relevant information, including the detection of logging activities is preserved in the image. Besides, wavelet compression reduces speckle significantly. Their conclusion was that the wavelet transform can be employed for the purpose of both data reduction and speckle reduction, incorporated into one processing step.

The second day of the Workshop started with the contribution of papers of the Network members of SYN-ERGY I Program; Schneider, Gossmann, Wunderle and Saurer, all from the Department of Physical Geography of the University of Freiburg, Germany. The first part of the talk focused on the application of data compression algorithms whereby the theoretical background to the wavelet compression procedure as applied to IPG was discussed. The second part discussed the application of interferometry for glaciological problems. Flow directions and velocity at the surface of two glaciers at 68º South on the west coast of the Antarctic Peninsula was investigated using interferometric techniques and a pair of single look complex images from the 15th and 16th October 1995 acquired during the tandem phase of the ERS-1 and ERS-2 satellites. The third part was to deal with the meteorological measurements in China for heat flux modelling. Unfortunately, the presentation was cancelled due to the absence of the speaker. Instead, the Schneider et al. paper on the 'Compression of NOAA/AVHRR Data with a Wavelet Transform' was presented. The speaker looked into the unsupervised classification, brightness temperatures, NDVI, BT4-BT5 and fractal dimension of the images and demonstrated by means of examples the various results of the research.

Cracknell's paper on 'Synergy In Remote Sensing — What's in a Pixel' was presented by Craig Cassells of ITC. The paper reviews the question of calibration of the detectors in an instrument and of the intercalibration of nominally identical members of a series of instruments; the effects of different methods of interpolation considered as well as the consequences of resampling in relation to the classification of an image. Several other topics were also considered and these include: the achievement of geometrical rectification, data compression or upscaling, mixed pixels and the study of sub-IFOV size objects.

The paper on 'Forestry information from microwave and optical remote sensing' was given by Tares. The study looked into the synergy of optical imaging spectrometer (AVIRIS) and polarimetric microwave (AIRSAR) data for forest resources assessment and also dealt with the development of an approach for feasible processing of large hyperspectral datasets. The synergy results showed the combined use of AIRSAR/AVIRIS data to improve the predictions significantly. In synergy with optical data, the improvement in performance of using the existing spaceborne SAR channels was stated minor.

The Tuesday afternoon session was devoted to an extended presentation of Munro on the activities of the West European Union Satellite Centre (WEUSC) in Spain and to the prototype SAR Geophysical Processor (GPROC) developed under the European Airborne Remote Sensing Capabilities Program (EARSEC, 1991-1994) of the Commission of The European Community coordinated by ESA. The latter was presented by Tares.

The talk on WEUSC included:

- An introduction to new sensors
- Preparation for multi-sensor, multi-temporal image analysis approaches for rapidly evolving crises including, the verifications of arms control agreements, crisis monitoring and management, maritime and environmental surveillance.
 - · Operational methodology development
 - Image archive resources.

GPROC is targeted for scientific users of SAR data and with the introduction of the software package some basic demonstration on the geophysical processor was given. Tares commented that a large software package for SUN Unix OS/Motif environment will be made available to the Synergy Network in the next few months.

The Workshop was officially closed at about 15.00 hours Tuesday by the Chairman. After the Workshop, the Network Members spent considerable time in reviewing the past three years collaboration, proposing improvement for "Synergy II" and planning further bilateral and multilateral researches cooperation between network members now that "Synergy I" research network has completed its tasks.

Proceedings of the final (Sixth) scientific workshop on the "Synergy of Remotely Sensed Data" is available in ITC. For more information, please call Mr. Craig Cassells, ITC, P.O.Box 6, 7500 AA, Enschede, The Netherlands. Tel. +31-(0)53-874 254, Fax.: +31-(0)53-874 336; EMail: Cassells@itc.nl

Tsehaie Woldai Enschede, The Netherlands

REPORT ON ICORG '97

(INTERNATIONAL CONFERENCE ON REMOTE SENSING AND GIS)

18-21 JUNE 1997, HYDERABAD, INDIA.

The ICORG '97 was organised by Professor MuraliKrishna, from the Jawaharlal Nehru Technological University, Hyderabad India. It is the third in a series of conferences, the previous two being organised in 1992 and 1995. The conference attracted a number of international visitors and exhibitors, as well as many scientists and exhibitors from India. ISPRS was represented by the Secretary General, Professor John Trinder, who also acted as Technical Program Chair. The opening session included presentations by the Minister of Technical Education from the state of Andhra Pradesh, the Vice Chancellor of the Jawaharlal Nehru Technological University and other dignitaries. The keynote address was given by Dr DP Rao, the Director of the National Remote Sensing Agency (NRSA) in Hyderabad India. In his presentation he referred to the developments of space technology in India, including its own vehicle, and the planned launch of 4 additional remote sensing satellites by the year 2000. These include two new satellites, one called 'Cartosat' with a pan camera with 1 or 2.5 m resolution with fore and aft stereo, and the other a 'resource sat' with 3 band multispectral camera.

The technical sessions of the conference commenced with a plenary session, in which invited review papers where given on the state-of-the-art of remote

sensing and GIS and developments from industry. The presented papers were given in two parallel sessions on topics such as Micro-level Planning, Digital Image Processing, GIS/GPS, Land Resources, Water Resources, Integrated Surveys, and Marine Resources. They generally described case studies of the applications of remote sensing and GIS to various projects in India. The papers were generally of a high standard and there were robust discussions on many papers. It is clear that many Indian scientists have a good knowledge of these fields. Plenary sessions covered amongst other matters, presentations by exhibitors, international and national, on the details of their products. In addition, an invited talk was given on digital image processing by the former Director of NRSA, Professor Deekshatalu, who is now Director of the UN affiliated CSSE-Asia and the Pacific in Dehradun, India.

The proceedings, which were prepared as a hard copy edition prior to the conference, included 122 papers totalling about 600 pages. It is proposed to include a selected set of conference papers in a special edition of the International Journal of Remote Sensing. The Proceedings can be obtained from **Professor I.V. MuraliKrishna**, Jawaharlal Nehru Technological University, Hyderabad 500 028 AP, India, FAX +91 40 397 648.

REPORT ON THE SIXTH UNITED NATIONS REGIONAL CARTOGRAPHIC CONFERENCE FOR THE AMERICAS

2-6 JUNE 1997. U.N. HEADQUARTERS, NEW YORK, U.S.A.

The sixth UN Regional Cartographic Conference for the Americas convened during the first week of June at the headquarters of the United Nations in New York in accordance with the UN Economic and Social Council (ECOSOC) decision of 12 July 1993. ISPRS is a Non-Governmental Organization (NGO) in consultative status with ECOSOC. The primary objective of the Conference is to provide a regional forum where government officials, planners, scientists and experts from the Americas and other regions can meet to address common needs, problems and experiences in the field of surveying and mapping, cartography, hydrography, remote sensing, land and geographical information systems, including educational and training aspects, scientific and technological requirements, implementation issues and benefits. Additional specific and related objectives are to report on: (a) the implementation of the resolutions of the Fifth UN Regional Cartographic Conference for the Americas, and (b) the contribution of surveying, mapping and charting to support the implementation of Agenda 21.

At the Opening Beatrice Labonne, Director of the UN Division for Economic and Social Development and Natural Resources Management (DESDNRM) and Executive Secretary of the Conference, welcomed the participants and gave an opening statement which stressed how recent changes in technology and communication are making it feasible for cartography and its related fields to be used as a tool needed for national, regional and global sustainable development. The officers of the Conference were then elected with Dr. Carlos M. Jarque of Mexico as President, Ing. Roberto Lopez Meyer of El Salvador as Vice President and Mr. Peter Parkinson of the UK as Rapporteur. Three technical committees on relevant topics were established to consider issues, review papers, draft resolutions and provide summary reports: "Land Resources and Environment Management" chaired by Mr. Santiago Borrero of Colombia; "Enabling Technologies" chaired by Mr. Costas Armenakis of Canada; and "Data Storage, Standardization and Presentation" chaired by Manuel Garcia Perez of Spain.

The scientific program began with Country Reports followed by sessions to review the latest technology in cartographic data acquisition, manipulation, storage and presentation, with special emphasis on potential applications in developing countries. During the week, papers were presented in sessions on the following eight areas of interest: (a) Automated mapping projects, (b) GIS, (c) Surveying and mapping, geodesy, map updating and gen-

eralization, (d) Cadastral surveying and land reform, (e) Remote sensing in cartography, (f) Thematic mapping of natural resources development and environment, (g) Hydrographic surveying and nautical charting, and (h) Aeronautical charting. Two ISPRS papers co-authored by 1st VP Shunji Murai and President Lawrence Fritz were presented by L. Fritz on "Activities of the International Society for Photogrammetry and Remote Sensing" and on "Integration of the 3S Technologies — Remote Sensing, GIS and GPS."

Some of the major points and issues raised during the sessions and discussions included: emphasis on the importance of these activities to address impacts and effects of major changes in the world's demographics, economics, ecology and use of technology; the uneven advancement of technological use around the world; efforts to implement cadastral reform; open access to global mapping data; the value of satellite imagery data to support national and regional planning and management programs; the need for geospatial frameworks for sustainable development; the value of standards and specifications in development of spatial data infrastructures; the desire for a permanent committee in the Americas to address GIS use and infrastructure issues; the role of NGO's, such as ISPRS, in addressing these issues; and issues related to assist member States in the region to fully utilize opportunities provided by the cartographic technologies and applications.

The essences of these and other items were summarized and formed the basis for the following 10 formal Resolutions resulting from the Conference. A summarization of the Conference Resolutions is:

1.- Seventh United Nations Regional Cartographic Conference (RCC) for the Americas

Recommends that ECOSOC approve that the 7th RCC for the Americas be convened no later than early 2001, and **further recommends** that with the assistance of some member states of the region, the Secretary-General promote an on-going dialogue between the member states and other stakeholders to ensure the implementation of the resolutions of the 6th UN RCC for the Americas.

2.- Establishment of a Working Group of delegates and experts to define the mission and focus of the Seventh United Nations Regional Cartographic Conference for the Americas

1517.5

Recommends the convening of a special working group from all UNRCC's and members states of the UN Economic Commission for Europe to re-engineer the operation of the conference to ensure that it is relevant to regional and global needs and addresses issues of importance to users of spatial data and land related information in the 21st century; and further recommends that (a) the working group develop a generic template for member states to report status and activities including relevant national indicators, and (b) investigate timing the UN RCC's to ensure that the conferences in Africa, Asia and Pacific, and the Americas are repeated by 12 month intervals followed by an inter-regional UN RCC at which they share global experiences and bring a global perspective in policy and decision making; and also recommends that the generous offer of Mexico to host the special working group of delegates and experts be pursued.

3.- Permanent Committee on GIS Infrastructure for the Americas

Recommends that member states take definite actions towards the establishment of a Permanent Committee for GIS Infrastructure for the Americas (PCGISIA), within one year, and invitations to participate be extended to all member states of the region, and further recommends that future reports by the PCGISIA be submitted for consideration to the UN RCC for the Americas.

4.- Spatial Data Infrastructure

Recommends that the UN, through this resolution, encourages all member states in the Americas to consider establishing a national spatial data infrastructure (NSDI), and also recommends that the UN encourages all member states in the Americas to consider participating in the work of the proposed PCGISIA and in the work of the International Organization for Standardization (ISO) Technical Committee 211 on Geographic Information/Geomatics, and further recommends that the UN encourages the proposed PCGISIA to endeavor to link the Americas Spatial Data Infrastructure into the Global Spatial Data Infrastructure.

5.- The role of the cadastre in spatial data infrastructure

Recommends that member states and appropriate stakeholders convene through the proposed PCGISIA, and with the assistance of the UN Secretary-General, a special working group to determine the role of cadastre in spatial data infrastructures within the context of a wider NSDI, and further recommends that the deliberations and recommendations be reported to the 7th UNRCC for the Americas, and also recommends that the special working group assess applicability to the Americas of the Bogor Declaration on cadastral reform and the need for guidelines.

6.- Development of the Global Map

Recommends that members of the Global Map project create a Global Mapping Forum of data providers and users to facilitate the development of the Global Map Network, with Internet or other means to facilitate communication and interaction, and recommends also establishing points of contact within National Mapping Organizations in facilitating the creation of such a forum, and further recommends the strengthening efforts and new initiatives between Global Mapping and those of various national and regional spatial data infrastructures.

7.- Enabling technologies

Recommends, that the Secretary-General with the support of member states and international scientific organizations, promote enabling geomatics technologies within all countries of the Region, by educating and regularly informing the community on their capabilities and progress, and further recommends making enabling technologies and relevant data more accessible, easy to use and understand while ensuring their sustainability and affordable cost.

8.- Inter-American Biodiversity Information Network

Recommends that member states of the region and non-governmental organizations consider joining and participating in the Inter-American Biodiversity Information Network (IABIN).

9.- Regional workshops and seminars on the benefits of advanced satellite imaging systems

Recommends that the United Nations within available resources, collaborate with International Scientific Organizations such as ISPRS to arrange for regional workshops and seminars on the benefits occurring from advanced satellite imaging systems capabilities for decision-makers and high level managers.

10.- Vote of thanks

To Conference hosts, organizers, Secretariat, officers, staff, et al.

The Conference was attended by 86 representatives of 37 countries and specialized agencies, intergovernmental and international scientific organizations. Most (51) of the presentations and related documentation was distributed and ISPRS can obtain copies for Members upon request. In the closing sessions the Conference discussed, modified and approved draft reports of the technical committees and resolutions. A final report will be issued by the UN.



PROFILE OF ISPRS SUSTAINING MEMBERS



ADAM TECHNOLOGY

Attn: Mr. Michael E. Goble-Garratt Enterprise Unit 1, Technology Park P.O. Box 380 Bentley, Western Australia 6102 Australia

Tel: +61-9-470-2322 Fax: +61-9-470-2303

AERIAL

Attn: Pierre Gallot 670 Avenue Jean Perrin 13851 Aix en Provence Cedex 3 France

Tel: +33-42-60-05-45 Fax: +33-42-24-26-04

AERO ASAHI CORPORATION

Attn: Kokichi Kimura 32nd Fl. Sunshine 60 Bldg. 1-1 Higashi-ikebukuro, 3 chome Toshima-ku, Tokyo 107 Japan

Tel: +81-3-3988-6811 Fax: +81-3-3988-4578

AEROFOTO CRUZEIRO S.A.

Av. Almirante Frontin 381 Bonsucesso, Rio de Janeiro - RJ Brazil

AGFA-GEVAERT N.V.

Attn: Frans Peeters ext. 4160 Septestraat 27 B-2640 Mortsel Belgium

ASIA AIR SURVEY CO. LTD.

Attn: Masataka Fuchimoto 2-18 Shinjuku-4, Shinjuku-ku Tokyo 160

Japan Tel: +81-3-5379-2151 Fax: +81-3-5379-2158

CARL ZEISS

Attn: Dr. H.-J. Hellmeier Postfach 1380 D-73446 Oberkochen Germany Tel: +49-7364-203889 Fax: +49-7364-204730

DLR - (GERMAN AEROSPACE RESEARCH ESTABLISHMENT)

Attn: M. Schroeder Postfach 11 16 D-82230 Wessling Germany Tel: +49-8153-282790 Fax: +49-8153-281444 E-mail: MS@zeus.oe.op.dlr.de

EARTHWATCH, INCORPORATED

Attn: Cathy Williams, Director, Marketing of Business Services 1900 Pike Road Longmont, CO 80501 USA

Tel: +1-303-682-3800 Fax. +1-303-682-3848

E-mail: CWilliams@digitalglobe.com

EASTMAN KODAK COMPANY

Aerial Systems, CM & S Attn: Leonard LaFeir 1447 St. Paul Street Rochester, NY 14653-7128 USA Tel: +1-716-253-1855 Fax: +1-716-253-0705

E-mail: http//:www@aerial.com

EURIMAGE

Attn: Marcello Maranesi Via E. D'Onofrio 212 00155 Rome Italy

Tel: +39-6-40-69-41 Fax: +39-6-40-69-42-32 E-mail: info@eurimage.it

FINNMAP FM-INTERNATIONAL OY

Attn: Paavo Martinmaa P.O. Box 14 FIN-00511 Helsinki Tel: +358-9-229-3060 Fax: +358-9-148-1711

E-mail: paavo.martinmaa@fminter.inet.fi

GEOCARTO INTERNATIONAL CENTRE

Attn: K. N. Au G.P.O. Box 4122 Room 217, Wah Ming Centre 421 Queen's Road West Hong Kong Tel: +852-2546-4262 Fax: +852-2559-3419

E-mail: geocarto@hkstar.com

GITC by

Attn: Johan Boesjes Nieuwedijk 43 8531 HK Lemmer The Netherlands Tel: +31-514-56-1854 Fax: +31-514-56-3898

HUNTING AEROFILMS LIMITED

Attn: Peter D. O'Connell, Managing Director Gate Studios Station Road Borehamwood, Hertfordshire WD6 IEJ United Kingdom

Tel: +44-81-207-0666 Fax: +44-81-207-5433

E-mail: 106233,3603@compuserve.com

INPHO GmbH

Attn: Manfred Sigle Smaragdweg 1 D-70174 Stuttgart Germany Tel: +49-711-228810

Tel: +49-711-228810 Fax: +49-711-2288111 E-mail: inpho@inpho.de

Interbranch Association "SOVINFORMSPUTNIK"

Attn: Victor N. Lavrov 47, Leningradshy prospect 125167 Moscow Russia Tel: +7-095-943-0757

Fax: +7-501-943-0585

INTERGRAPH CORPORATION

Attn: Phil Kern Mail Stop IW17B6 Huntsville, AL 35894-0001 USA Tel: +1-205-730-1827

Fax: +1-205-730-6750

KAMPSAX GEOPLAN

Attn: Peter N. Hansen Stamholmen 112 DK-2650 Hvidovre Denmark

Tel: +45-36-39-09-00 Fax: +45-36-77-24-21

KIMOTO CO., LTD.

Attn: Y. Endo, System Sales Group BYGS Bldg 2-19-1, Shinjuku, Shinjuku-ku, Tokyo 160 Japan

Tel: +81-3-3350-0641 Fax: +81-3-3350-4900

KOKUSAI KOGYO CO., LTD.

Attn: Susumu Horibe 3-6-1 Asahigaoka Hino-city, Tokyo 191 Japan

LEICA AG

Photogrammetry & Metrology Attn: David Hughes Head, Marketing PGS/LIS Monchmattweg 5 CH-5035 Unterentfelden Switzerland Tel: +41-62-737-6767 Fax: +41-62-733-0734

Fax: +41-62-723-0734 E-mail: hdw@pmu.leica.ch

LOCKHEED MARTIN CORPORATION Management & Data Systems

Management & Data Systems Attn: John Baran P.O. Box 8048-13 E18 Philadelphia, PA 19101 USA

Tel: +1-610-531-6000 Fax: +1-610-962-2153 **MATRA CAP Systèmes**

Attn: Michel Mariton 6 rue Dewoitine, BP 14 F-78142 Velizy-Villacoublay Cedex France

Tel: +33-1-34 63 76 01 Fax: +33-1-34 63 74 44

NATIONAL INSTITUTE FOR SPACE RESEARCH (INPE)

Attn: Thelma Krug Avenida dos Astronautas 1758 Jardim da Granja 12227-010 - Sao Jose dos Campos, SP Brazil

Tel: +55-12-325-6450 - +55-12-341-1868 Fax: +55-12-325-6460

E-mail: thelma@ltid.inpe.br

NATIONAL REMOTE SENSING AGENCY

Attn: B. L. Deekshatulu, Director Department of Space Government of India Balanagar, Hyderabad - 500 037 India

Tel: +91-40-278360

Fax: +91-40-277210 & 278648 E-mail: bld%nrsa-hyd@uunet.in

OPEN GIS CONSORTIUM

Attn: Lance McKee 35 Main St., Suite 5 Wayland, MA 01778 USA

Tel: +1-508-655-5858 Fax: +1-508-655-2237 E-mail: dschell@opengis.org PASCO CORPORATION

Attn: Shigeaki Yomoda Office of Technology Development No. 1-2,1 chome, Higashiyama

Meguro-ku, Tokyo 153 Japan

Tel: +81-3-3715-1615 Fax: +81-3-3715-6600 E-mail: D/J/153ka/41

SAAB SURVEY SYSTEMS

Attn: Birgitta Edquist Karlsson PO Box 1017 S-SSI 11 Jonköping

Sweden

Tel: +46-36-194800 Fax: +46-36-194588

E-mail: birgitta.edguist@survey.combitech.se

SCOT CONSEIL

Attn: Gérard Bégni 1, rue Hermès Parc du Canal 31526 Ramonville Cedex France

Tel: +33-61-39 46 07 Fax: +33-61-39 46 10

SHIN GIJUTSU CONSULTANT CO., LTD.

Attn: Yoshito Miyatsuka, Tokyo Br. Mgr. 988, Bessho, Hachioji-City

Tokyo 192-03

Japan

SISCAM

Attn: Giancarlo Capanni Via Masaccio 87 50132 Florence Italy

Tel: +39-55-2476.020 Fax: +39-55-2347.760 E-mail: SISCAM@ats.it

SPACE IMAGING INC.

Attn: Alba Gillis 9351 Grant St. Suite 500 Thornton, CO 80229 USA

Tel: +1-800-693-4454 or +1-303-254-2107

Fax: +1-303-254-2215

SPOT IMAGE

Attn: Jacques Mouysset 5 rue des Satellites

BP 4359

F-31030 Toulouse Cedex 4 France

Tel: +33- 5 62-19-4040 Fax: +33- 5 62-19-4011

VISION INTERNATIONAL, a division of AUTOMETRIC INC.

Attn: Janine Hussey 5301 Shawnee Road Alexandria, VA 22312 USA

Tel: +1-703-658-4076 Fax: +1-703-658-4021

ACKNOWLEDGEMENTS

We have also received the profiles of KARL ZEISS (Germany), INPHO GmbH (Germany), SPOT IMAGE (France) and MATRA Systemes & Information (France). This information will be included in the next ISPRS Highlights.










inpho





3D VISUALIZATION, IMAGE PROCESSING, AND SYSTEM DEVELOPMENT

From its founding in 1957, Autometric has become a market leader providing information systems and services in 3D visualization, reconnaissance, and remote sensor imagery-related areas. With the creation of Vision International, Autometric has become the premier provider of photogrammetric, spatial data system, and geographic information system (GIS) software to the mapping community. Today, as an employeeowned company, Autometric draws upon a wealth of professional talent and technological resources.

The company offers products and information services in four related areas:

- Remote Sensor Image Processing, Interpretation, and Analysis
- · Digital Mapping and Spatial Data Systems

- · Visualization, Modeling and Simulation Systems
- High-End Systems Integration/Engineering

From theater combat to space operations, from interactive terrain visualization to a geographically enhanced transportation system, Autometric has changed the way decision makers look at the world around them. In an increasingly competitive environment, Autometric allows you to make informed decisions at the earliest possible moment.

With headquarters in Alexandria, Virginia, offices across the nation, and a distribution network worldwide, Autometric has enjoyed steady business growth and increasing financial success. The company has the unique positioning and credentials to design, develop, integrate, and deliver solutions that can satisfy their customer's growing needs for geo-based information.



SPACE IMAGING EOSAT COMPANY DESCRIPTION

Already the leader in commercializing the world's most advanced Earth observation technology, Thornton, Colorado-based Space Imaging EOSAT will open a new era of precision Earth observation with the December, 1997 launch of its pioneering one-meter resolution imaging satellite. The launch of IKONOS 1 will put into orbit the world's most accurate and advanced commercial imaging satellite capable of producing images of objects on the Earth's surface as small as one-meter in size. This first-of-a-kind satellite system will add a critical new tool to Space Imaging EOSAT's current offering of worldclass CARTERRA™ Earth information products.

Since its 1994 founding, Space Imaging EOSAT has built one of the world's largest constellations of satellites and aerial mapping sources capable of providing a broad assortment of timely, quality information about the Earth. The satellite constellation, which includes the flagship Landsat satellites, the Indian Remote Sensing (IRS) satellites, Japan's JERS satellite, and the European Space Agency's ERS satellites, enables Space Imaging EOSAT to provide products that serve the global marketplace for regional and local mapping, environmental monitoring, weather analysis, ocean mapping, infrastructure manage-

ment, agricultural monitoring, emergency response and an array of other applications.

In partnership with ANTRIX, the marketing arm of the Indian Space Research Organization, Space Imaging EOSAT has exclusive marketing and distribution rights to image products derived from the IRS-IC satellite, which produces five-meter resolution image products, the highest resolution commercially available today. Adding to this resource is Space Imaging EOSAT's unique Mapping Alliance Program with leading U.S. aerial services and mapping companies, which contributes to Space Imaging EOSAT's position as the world's largest provider of Earth information products and services.

According to leading market research firms, the size of the global geographic information system market, including commercial and government hardware, software and services, will reach an estimated \$6.5 to \$7 billion worldwide, and \$2.5 to \$3 billion in North America, in annual revenues in 1997. Industry professionals also estimate that the market has historically grown at a rate of between 15 to 20 percent per year. Space Imaging EOSAT believes that the market growth rate will accelerate as new and better sources of digital Earth information becomes available and new applications are developed.



ISPRS EVENTS CALENDAR



1 July 1997 Version

Look for updated Calendar Information on the ISPRS Home Page http://www.geod.ethz.ch/ISPRS

Send Updates to: J. Heckman Fax: +1-610-354-6255 Email: jheckman@pcmsgw.vf.lmco.com

* = New or updated information; C = ISPRS Meeting- Dates Confirmed and approved by Council; F = Facsimile; tbr = ISPRS Proposed Meeting - dates/location to be resolved pending Council approval; E = E-mail; P = T elephone

ISPR5	1 9	9	7 ISPRS
DATE 30 Jun - 2 Jul 97	EVENT 53rd ION "Future of Navigation: Facing the Challenges"	SITE Albuquerque, USA	ION P: +1-703-683-7101/F: 683-7105 www.ion.org
30 Jun - 11 Jul 97	International Seminar on Satellite Image Digital Procesing Applied to Cartography (IGN / Spain, IPGH / PIGH, INEGI / Mexico)	Aguascalientes, AGS, MEXICO	Maria Elena Flores M. (INEGI) F: +52-49-181280, P: +52-49-186237 E: mflores@cap.inegi.gob.mx
5-9 Jul 97	The 8th International Conference on Advanced Robotics, ICAR'97	Monterey, USA	Prof. Antti Koiva P: +1-317-494-3436/F: 494-0880 E: koivo@ecn.urdue.edu www.cs.cmu.edu/afs/cs/project/space/www/cira97/
7-10 Jul 97	3rd International Airborne Remote Sensing Conference and Exhibition	Copenhagen, DENMARK	ERIM/Airborne Conference P: +1-313-994-1200 x3234/F: 994-5123 E: wallman@erim.org www.erim.org/CONF/
7-12 Jul 97	International Conference on Forest Products for Sustainable Forestry	Pullman, USA	IUFRO Division 5 Conference F: +1-509-535-0945
8-11 Jul 97	Joint Workshop on Metadata Registries	Berkeley, USA	John L. McCarthy P: +510-486-5307/F: 486-7891 E: JLMcCarthy@lbl.gov www.lbl.gov/~olken/EPA/Workshop/call.html
10-11 Jul 97	CIRA '97 "Computational Intelligence in Robotics and Automation"	Monterey, USA	Prof. Antti Koiva P: +1-317-494-3436/F: 494-0880 E: koivo@ecn.urdue.edu www.cs.cmu.edu/afs/cs/project/space/www/cira97
14-17 Jul 97	International Conference on "Image Processing and Applications" (IPA '97)	Dublin, IRELAND	IPA '97 Secretariat E: sgriffiths@iee.org.uk
17-19 Jul 97	EARSeL Workshop on "Laser Remote Sensing of Land and Sea"	Tallinn, ESTONIA	M. Godefroy P: +33-1-45-56-73-60/F: 56-73-61 E: EARSeL@meteo.fr
19-23 Jul 97	URISA '97 "Integrating Information Technology" 35th Annual Conference and Exposition	Toronto, ONTARIO	URISA P: +1-202-289-1685/F: 842-1850 E: training@urisa.org
21-23 Jul 97	IFAC Workshop Intelligent Manufacturing Systems	Seoul, KOREA	Hyung Suck Cho F: +82-42-8693210 E: hscho@ica.kalat.ac.kr

ISPRS	1 9	9	7 ISPRS
DATE 22-26 Jul 97 *	IAG 13th International Symposium on Earth Tides	SITE Brussels, BELGIUM	Prof. Wenzel Universitat Karlsruhe, Germany
25 Jul-1 Aug 97	SPIE's International Symposium on "Optics, Imaging and Instrumentation"	San Diego, USA	SPIE P: +1-360-6763290/F: 6471445 E: spie@spie.org www.spie.org/
26-30 Jul 97	"Softcopy Photogrammetry Applications: Using the Tools"	Arlington, USA	ASPRS P: +1-301-493-0290 www.asprs.org/asprs
3-8 Aug 97	IGARSS '97 "Remote Sensing - A Scientific Vision for Sustainable Development"	SINGAPORE	P: +1-713-291-9222/F: 291-9224 E: tstein@phoenix.net www.phoenix.net/~tstein/igarss
3-8 Aug 97	SIGGRAPH '97	Los Angeles, USA	Steve Koppel E: koppel@siggraph.org
6-8 Aug 97 *	Information Agriculture Conference '97	Champaign-Urbana, USA	Potash & Phosphate Institute P: +1-314-331-8385/F: 331-1846 E:conference@smtp.lms.usace.army.mil
10-24 Aug 97	GeoInformatics Conference of the International Eurasian Academy of Sciences	Beijing, CHINA	P: +86-10-649-15044/F: 11544
12-29 Aug 97	"Physical Processes in the Coastal Zone: Computer Modelling and Remote Sensing"	Dundee, UK	Sheila Newcombe P: +44-1382-344933/F: 345415 E: S.K.Newcombe@dundee.ac.uk
18-22 Aug 97	Global Conference on Environmental Education	New Delhi, INDIA	Indian Environmental Society P: +91-11-222-3311/F: 331-7301
18-22 Aug 97	Tri-Service CADD/GIS/FM Symposium '97 & USCoE Surveying, Mapping and Remote Sensing Conference	St. Louis, USA	John Palatiello P: +1-703-391-2739/F: 476-2217 E: johnmapps@aol.com www.lms.usace.army.mil
24-28 Aug 97	iKusasa CONSAS '97 "Surveying Tomorrow's Opportunities"	Durban, SOUTH AFRICA	F. von Oettingen P: +27-31-303-2480/F: 239-441 E: candp@global.co.za www.und.ac.z.und/survey/consas/consas
24-29 Aug 97	15th IMACS World Congress	Berlin, GERMANY	V. Pluri P: +39-2-23993806/F: 23993411 E: pluri@elet.pollmt.it
25-26 Aug 97 C	International Workshop on "Dynamic and Multi-Dimensional GIS" by ISPRS IC WG IV/III.1, WG II/1, WG IV/1, WG IV/3 and IGU GIS Study Group	Hong Kong	F: +852-2330-2994 E: IszIli@polyu.edu.hk Dr. M. Molenaar (Chair ICWG IV/III.1) Dr. M. Ehlers (Chair WG II/1) Dr. Lutz Pluemer (Chair WGIV/1) Dr. Jun Chen (Chair WGIV/3)
27-29 Aug 97 *	Third International Surveying and Mapping Users Conference and Exposition	Sunnyvale, USA	Users Conference Coordinator P: +1-408-481-8658/F: 481-7781 E: user_expo@trimble.com

ISPRS	1 9	9	7 1575
DATE	EVENT	SITE	CONTACT
2-4 Sep 97	23rd Annual Conference & Exhibition of the Remote Sensing Society - RSS'97 "Observations and Interactions"	Reading, UK	RSS97 Dept. of Geography P: +01734-318733/F: 755865 E: rss97@geography.reading.ac.uk
3-9 Sep 97	- XVIII Brazilian Congress of Cartography, and - Scientific Assembly of the IAG	Rio de Janeiro, BRAZIL	Sociedade Brasileira de Cartografia P: +55-21-240-6901/F: 262-2823
7-14 Sep 97	"Unadapted Regions - Their Management, Environmental Protection and Documentation"	Kamtchatka Peninsula, RUSSIA	Dr. Tomas Benes P: +42-202-800163/F: +42-202-803371
8-10 Sep 97 *	First European Conference on Precision Agriculture	Coventry, UK	SCI Conference Dept. P: +144-171-235-3681/F: 235-7743 E: conferences@chemind.demon.co.uk
8-9 Sep 97	- 9th Session of the UN Group of Experts on Geographical Names - 7th UN Conference on the Standardization of Geographical Names	Teheran, IRAN	S. El-Hakim P: +1-613-991-6381/F: 952-0215 E: Elhakim@iit.nrc.ca
9-11 Sep 97 C	ISPRS WG III/2, WG III/3 and WG II/8 Workshop on "Theoretical and Practical Aspects of Surface Reconstruction and 3D Object Extraction"	Haifa, ISRAEL	Prof. Amnon Krupnik (Chair WG III/2) P: +972-4-829-2661/F: 823-4757 E: krupnik@tx.technion.ac.il www.technion.ac.il/people/krupnik/workshop/html
9-13 Sep 97 C	ISPRS Joint Meeting - Council and Technical Commission Presidents	Natal, BRAZIL	Prof. J. Trinder (Secretary General) P +61-2-385-5308 /F: 313-7493 E: j.trinder@unsw.edu.au
14-17 Sep 97	ICSPAT - 8th International Conference on Signal Processing Applications and Technology	San Diego, USA	E: DSP@MFI.COM
15-19 Sep 97	ISTANBUL - 97	Istanbul, TURKEY	F: +90-212-251-5086 E: gis@çgps.ins.itu.edu.tr
16-19 Sep 97	ION GPS '97	Kansas City, USA	Dr. Penina Axelrad P: +1-303-492-6872/F: 492-2825 E: axelrad@spot.colorado.edu
17-19 Sep 97 C	Joint ISPRS Commission III/IV Workshop: "3D Reconstruction and Modeling of Topographic Objects"	Stuttgart, GERMANY	Dr. E. Baltsavias (Chair IC WG IV / III.2) Dirk Stallman (Organizing Committee) P: +49-711-121-3387/3201 / F+: 49-711-1213297 E: Dirk.Stallmann@ifp.uni-stuttgart.de http://wwwradig.informatik.tu-muenchen.de/ISPRS/ Dr. Wolfgang Eckstein (Chair WG III/4) Prof. Roy Welch (Chair WG IV/2)
22-26 Sep 97	"46th Photogrammetric Week"	Stuttgart, GERMANY	Martina Kroma P: +49-711-121-3201/F: 121-3297 E: martina.kroma@ifp.uni-stuttgart.de
28 Sep-2 Oct 97	"Photonics East"	Philadelphia, USA	SPIE P: +1-360-6763290/F: 6471445 E: spie@spie.org www.spie.org/
29 Sep-2 Oct 97 C	4th Conference on "Optical 3-D Measurement Techniques" by ISPRS Commission V, FIG Com 6, ARIDA, SGPBF	Zurich, SWITZERLAND	Liliane Steinbruekner P: +41-1-633-3157/F: 633-1101 E: steinbruekner @geod.ethz.ch
29 Sep-2 Oct 97	ISPRS Joint Workshop on "Imaging Sensors and Mapping from Space" by ISPRS WG I/1, WG I/3, & WG IV/4	Hanover, GERMANY	Dr. Karsten Jacobsen (Chair WG I/3) P: +49-511-762-2485/F: 762-2485 E: karsten@ipi.uni-hannover.de Dr. Manfred Schroeder (Chair WG I/1) Prof. G. Konecny (Chair WG IV/4)

ISPR5	1 9	9	7 ISPR5
DATE	EVENT	SITE	CONTACT
1-3 Oct 97 C	CIPA International Symposium 1997 "Photogrammetry in Architecture Archaeology and Urban Conservation"	Goteborg, SWEDEN	A. Boberg P: +46-8-790-7347/F: 790-7343 E: abg@geomatics.kth.se
6-8 Oct 97	International Workshop on "Neural Networks Identification, Control, Robotics, and Signal/Image Processing"	Hamamatsu, JAPAN	V. Pluri P: +39-2-23993806/F: 23993411 E: pluri@elet.polimt.it
6-10 Oct 97	European Symposium on "Satellite and Airborne Remote Sensing"	Rome, ITALY	Ms. Susan Jones F: +49-30-883-8811
6-11 Oct 97	Geodetic Week Berlin '97	Berlin, GERMANY	S. Petrovic P: +49-30-314-23205/F: 21973 E: gw97@mca.bv.tu-berlin.de www.geodey.tu-berlin.de
7-9 Oct 97	ISPRS WG I/2 & WG II/3 Workshop "From Producer to User" on: a) User Requirements of Archiving, Pre-Processing & Dissemination of Satellite Image Data; b)Impact of Spatial Data Handling Technologies in Heterogeneous Environments	Boulder, USA	Camilla Mahlander P: +46-8-790-8633/F: 790-7343 E: millam@geomatics.kth.se Dan Rosenholm (Chair WG I/2) Henrik Osterlaund (Chair WG II/3)
12-19 Oct 97	10th International Congress of Mine Surveying	Perth, AUSTRALIA	ISM
14-17 Oct 97	The First North American Symposium on Small Format Aerial Photography	Cloquet, USA	ASPRS P: 301-493-0290/F: 493-0208 E: asprs@asprs.org www.asprs.org/asprs
20-25 Oct 97	18th Asian Conference on Remote Sensing	Kuala Lumpur, MALAYSIA	MACRES. E: macres@macres.sains.my P: +60-3-264.5640, F: +60-3-264.5650
22-24 Oct 97	Introduction to Wetland Remote Sensing and Mapping	Lafayette, USA	USGS P: +1-318-266-8500/F: 266-8513
26-29 Oct 97 *	International Conference on Image Processing "ICIP-97"	Santa Barbara, USA	B.S. Manjunath E: manj@ece.ucsb.edu
26-30 Oct 97	GIS/LIS 1997	Cincinnati, USA	ASPRS P: +1-301-493-0290/F: 493-0208 www.us.net/asprs/
27-31 Oct 97 *	ISPRS WG VI/3 Meeting 'International Cooperation and Technology Transfer'.	Bahía Blanca, ARGENTINA	Prof. Luigi Mussio (Chair WG VI/3) P: +39-2-2399-6501/F: 2399-6530 E: luigi@ipmtf2.topo.polimi.it
2-7 Nov 97	VIII Latin American Symposium on Remote Sensing SELPER	Merida, VENEZUELA	Lic. Ramiro Salcedo P: +58-2943-2122/F: 943-1011 E-mail:fii@conicit.ve
6-7 Nov 97	IAIF '97 - International Workshop on "Image Analysis and Information Fusion"	Adelaide, AUSTRALIA	Pamela Mibus P: +61-8-83025019/F: 83023124 E: pamela.mibus@cssip.edu.au www.cssip.edu.au/Conferences/IAIF/Welcome.html
10-14 Nov 97	III Eurolatinamerican Space Journeys	Mexico D.F., MEXICO	Exequiel Chavez A. (Com. Fed. Telecomunicaciones) F: +52-5-613.6284, E: jroch@cicese.mx
9-12 Nov 97	Intelligent Transport Systems Conference "ITSC '97"	Boston, USA	IEEE P: +1-617-890-5290/F: 890-5294 E: secboston@ieee.org www.ieee.org/itsc/itsc97
13-14 Nov 97	5th ACM Workshop on Geographic Information Systems	Las Vegas, USA	Prof. R. Laurini F: +33-4-72-43-88-99 E: Robert.Laurini@if.insa-lyon.fr

ISPRS	1 9	9	7 ISPAS
DATE 16-19 Nov 97	EVENT IS&T/SID 5th Color Imaging Conference	SITE Scottsdale, USA	IS&T P: +1-703-642-9090/F: 642-9094 E: info@imaging.org www.imaging.org
17-19 Nov 97	12th International Conference & Workshops on "Applied Geologic Remote Sensing"	Denver, USA	R. Rogers P: +1-313-994-1200/F: 994-5123 E. raeder @erim.org www.erim.org/CONF/
19-20 Nov 97 C	International Symposium "Modern Problems of the Cadastre"	Sofia, BULGARIA	Prof. G. Milev P: +359-2-893-379/F: 879-360 E: Milev@bgearn.acad.bg
24-25 Nov 97 C	ISPRS WG VII/2 & ISRS - Workshop on "Application of Remote Sensing and GIS for Sustainable Development"	Hyderabad, INDIA	National Remote Sensing Agency P: +91-040-278-360/F: 277-210 E: dpr@nrsa-hyd.globemail.com
Nov 97 tbr	World Conference on "The Role of Earth Observation Data in Forecasting, Managing and Recovering from Natural Disasters"	London, UK	Dr. D. Sloggett P: +44-1483-740-0014/F: 740-231
1-4 Dec 97	4th Asia-Pacific Conference on "Multilateral Cooperation in Space Technology and Application"	BAHRAIN	Dr. Waheeb Essa Alnaser P: +973-688381/F: 683278 E: waheeb@sci.uob.bh www.uob.bh/
3-5 Dec 97 ★	"Land Satellite Information in the Next Decade II" Sources and Applications	Washington, DC, USA	ASPRS P: +1-301-493-0290/F: 493-0208 E: asprs@asprs.org
8-12 Dec 97	IEEE 3 rd International Conference on "Algorithms and Architectures for Neural Processing"	Melbourne, AUSTRALIA	V. Pluri P: +39-2-23993606/F: 23993411 E: pluri@elet.polimit.it
13-19 Dec 97 C *	International Symposium on Spectral Sensing Research, ISSSR 1997 "Observation to Information"	San Diego, USA	P: +1-202-393-1648/F: 628-8498 E: register@isssr.org www.isssr.org
ISPRS DATE	1 9	9 SITE	8 ISPRE
26-31 Jan 98	EARSeL Conference - "Fusion of Earth Data: Merging Point Measurements, Raster Maps and Remotely Sensed Images"	Cote d'Azur, FRANCE	M. Godefroy P: +33-1-45-56-73-60/F: 56-73-61 E: EARSeL@meteo.fr
9-13 Feb 98	WSCG'98: The Fifth International Conference in Central Europe on Computer Graphics and Visualization	Plzen, West Bohemia, CZECH REPUBLIC	Vaclav Skala P: +420-19-2171-188, F:+420-19-7822-578 E: skala@kiv.zcu.cz Subject: WSCG INFO
23-27 Feb 98 C	ISPRS Commission I Symposium - "Sensors, Platforms and Imagery"	Bangalore, INDIA	Dr. George Joseph (President Com I) P: +91-79-642-3956/F 656-8073 E: george@sac.ernet.in
Feb 98	Illrd Venezuelan Congress of Geodesy with International Participation	Maracaibo, Venezuela	Prof. Heinz Henneberg F: +58-61-523759
Feb/Mar 98 tbr	ISPRS Council Meeting	tbr	Prof. J. Trinder (Secretary General) P: +61-2-385-5308 /F: 313-7493 E: j.trinder@unsw.edu.au

ISPRS	1 9	9	8 ISPRS
DATE	EVENT	SITE	CONTACT
30 Mar-4 Apr 98 *	1998 American Society for Photogrammetry & Remote Sensing and Resource Technology Institute Annual Conference	Tampa, USA	ASPRS/RTI P: +1-301-493-0290/F: 493-0208 E: abstract@asprs.org
26-29 April 98 *	AM/FM International XXI Conference	San Jose, USA	AM/FM International P: +1-303-337-0513/F: 337-1001 E: amfmintl@aol.com
27-30 April 98	International Conference on Warning and Correction Actions for Seismic, Volcanic and Tsunamis Risks	Santiago, CHILE	IGM, IUGG / Chile P: +56-2-696.8221, F: +56-2-698.8278 E: seisvolc@conf.dgf.uchile.cl
20-22 May 98 *	International Symposium on Spatial Data Accuracy Assessment in Natural Resources and Environmental Sciences	Quebec City, CANADA	3rd Spatial Accuracy Symposium P: +1-418-656-5491/F: 656-3607 E: spatial.accuracy@scg.ulaval.ca www.crg.ulaval.ca/
May 98 tbd	18th EARSeL Symposium "Operationalisation of Remote Sensing - a step further"	Enschede, NETHERLANDS	M. Godefroy P: +33-1-45-56-73-60/F: 56-73-61 E: EARSeL@meteo.fr
2-5 Jun 98 C	ISPRS Commission V Symposium - "Close-Range Techniques and Machine Vision"	Hakodate, JAPAN	Dr. H. Chikatsu (President Com V) P: +81-492-96-2911/F: 96-6501 E: chikatsu@g.dendai.ac.jp
8-12 Jun 98	27th International Symposium on Remote Sensing of Environment: "Information for Sustainability"	Tromsø, NORWAY	Norwegian Space Centre F: +47-22-51-1801 E: isrse@spacecentre.no www.spacecentre.no
22-26 Jun 98	"5th Circumpolar Remote Sensing Symposium"	Dundee, UK	Sheila Newcombe P: +44-0-1382-344933/F: 345415 E: S.K. Newcombe@dundee.ac.uk
6-10 Jul 98 C	ISPRS Commission III Symposium - "Theory and Algorithms"	Columbus, Ohio USA	Dr. Toni Schenk (President Com III) P: +1-614-292-7126/F: 292-2957 E: schenk.2@osu.edu
13-17 Jul 98 C	ISPRS Commission II Symposium - "Systems for Data Processing Analysing and Representation "	Cambridge, UK	Prof. Ian J. Dowman (President Com II) P: +44-171-380-7226/F: 380-0453 E: idowman@ps.ucl.ac.uk
19-23 Jul 98	URISA '98	Charlotte, NC	URISA P: +1-202-289-1685/F: 842-1850
19-26 Jul 98	XXI International Congress of Surveyors (FIG '98) (with IUSM Executive Board & Council Meetings)	Brighton, UK	FiG '98 P: +44-171-393-4960/F: 872-0045 www.cesgil.city.ac.uk/fig
10-15 Aug 98	"Applications of Remote Sensing Data in Environmental Hazard Zoning and Mapping"	ERITREA	AARSE P: +234-1-820-191/F: 820-191
20-26 Aug 98	Sixteenth World Congress of Soil Science	Montpellier, FRANCE	CNEARC F: +33-67-410232
24-26 Aug 98 C	ISPRS Commission VI Symposium - "Education and Communications"	Dempasar Bali, INDONESIA	Prof. K. Villanueva (President Com VI) P: +62-22-250-1116/F: 250-1116 E: klaas@melsa.net.id
Sep 98 tbr	ISPRS Joint Meeting - Council and Technical Commission Presidents	tbr, GERMANY	Prof. J. Trinder (Secretary General) P: +61-2-385-5308/F: 313-7493 E: j.trinder@unsw.edu.au

ISPRS DATE	1 9	9 SITE	8 ISFRS
1-4 Sep 98 C	ISPRS Commission VII Symposium - "Resource and Environmental Monitoring"	Budapest, HUNGARY	Dr. Gabor Remetey-Fülöpp (President Com VII) P: +36-1-301-4052/F: 301-4691 E: gabor.remetey@f-m.x400gw.itb.hu
7-10 Sep 98 C	ISPRS Commission IV Symposium - "Mapping and Geographic Information Systems"	Stuttgart, GERMANY	Prof. Dieter Fritsch (President Com IV) P: +49-711-121-3386/F: 121-3297 E: Dieter.Fritsch@ifp.uni-stuttgart.de
ISPR5	1 9 EVENT	9 SITE	9 ISFRS
1-5 Feb 99 C	Workshop for WG VI/3	Cape Town, SOUTH AFRICA	Prof. Luigi Mussio (Chair WG VI/3) P: +39-2-2399-6501/F: 2399-6530 E: luigi@ipmtf2.topo.polimi.it
Apr-May 99 tbr	ISPRS Joint Meeting - Council and Technical Commission Presidents	Amsterdam, NETHERLANDS	Prof. J. Trinder (Secretary General) P: +61-2-385-5308/F: 313-7493 E: j.trinder@unsw.edu.au
1-3 Jun 99	Remote Sensing & Forest Monitoring Conference	Warsaw, POLAND	T.Z-Niedzwiecki F: +48-22-491-375 E: tzawila@giswitch.sggw.waw.pl
14-21 Aug 99	ICA - Ottawa 1999 "Touch the Past, Visualize the Future"	Ottawa, CANADA	P: +1-613-992-999/F: +995-8737 E: ica1999@ccrs.nrcan.gc.ca www.ccrs.nrcan.gc.ca/ica1999/
Sep 99 tbr	ISPRS Working Groups III/1, III/2, III/3, III/4 & II/8 Conference on Digital Photogrammetry	Stuttgart, GERMANY	Dr. Christian Heipke (Chair WG II/8) P: +49-89-2892-2671/F: 280-9573 E: chris@photo.verm.tu-muenchen.de www.photo.verm.tu-muenchen.de
Oct 99 tbr	ISPRS Council Meeting	tbr	Prof. J. Trinder (Secretary General) P +61-2-385-5308/F: 313-7493 E: j.trinder@unsw.edu.au
Nov. 1999	IX Latinamerican Symposium on Remote Sensing (SELPER)	tbr, BRAZIL	SELPER / Brazil Dr. Roberto Pereira Da Cunha (INPE) F: +55-123-412077, P: +55-123-229816
ISPRS DATE	2 0 EVENT	O	O ISPRS
Jan 31-4 Feb 2000 C	Workshop for WG VI/3	Ljubljana, SLOVENA	Prof. Luigi Mussio (Chair WG VI/3) P: +39-2-2399-6501/F: 2399-6530 E: luigi@ipmtf2.topo.polimi.it
Mar 2000 tbr	ISPRS Joint Meeting - Council and Technical Commission Presidents	tbr, HUNGARY	Prof. J. Trinder (Secretary General) P: +61-2-385-5308/F: 313-7493 E: j.trinder@unsw.edu.au
14-26 Jul 2000 C	XIX Congress of the International Society for Photogrammetry and Remote Sensing "Geo-Information for All"	Amsterdam, NETHERLANDS	Prof. Klaas Jan Beek (Congress Director) P: +31-53-48724-214 /F: 4874-200 E: ISPRS@ITC.NL

INTERNATIONAL WORKSHOP ON "DYNAMIC AND MULTI-DIMENSIONAL GIS" BY ISPRS IC WG IV/III.1, WG II/1, WG IV/1. WG IV/3 AND IGU GIS STUDY GROUP

HONG KONG, 25-26 August 1997

CONTACT ADDRESS: F: +852-2330-2994, E: Iszlli@polyu.edu.hk; Dr. M. Molenaar (Chair ICWG IV/III.1); Dr. M. Ehlers (Chair WG II/1); Dr. Lutz Pluemer (Chair WGIV/1); Dr. Jun Chen (Chair WGIV/3)

ISPRS WG III/2, WG III/3 AND WG II/8 WORKSHOP ON "THEORETICAL AND PRACTICAL ASPECTS OF SURFACE RECONSTRUCTION AND 3D OBJECT EXTRACTION"

Haifa, ISFAEL, 9-11 September 1997

CONTACT ADDRESS:

Prof. Amnon Krupnik (Chair WG III/2) P: +972-4-829-2661/F: 823-4757 E: krupnik@tx.technion.ac.il

www.technion.ac.il/people/krupnik/workshop/html

JOINT ISPRS COMMISSION III/IV WORKSHOP: "3D RECONSTRUCTION AND MODELING **OF TOPOGRAPHIC OBJECTS"**

Stuttgart, GERMANY 17-19 September 1997

http://wwwradig.informatik.tu-muenchen.de/ISPRS/

CONTACT ADDRESS: Dr. E. Baltsavias (Chair IC WG IV / III.2) Dr. Wolfgang Eckstein (Chair WG III/4) Prof. Rov Welch (Chair WG IV/2) Dirk Stallman (Organizing Committee) P: +49-711-121-3387/3201 / F+: 49-711-1213297 E: Dirk.Stallmann@ifp.uni-stuttgart.de

4TH CONFERENCE ON "OPTICAL 3-D **MEASUREMENT TECHNIQUES" BY ISPRS** COMMISSION V, FIG COM 6, ARIDA, SGPBF

Zurich, SWITZERLAND, 29 Sep. - 2 Oct. 1997

> CONTACT ADDRESS: Liliane Steinbruekner P: +41-1-633-3157/F: 633-1101 E: steinbruekner @geod.ethz.ch

ISPRS JOINT WORKSHOP ON "IMAGING SENSORS AND MAPPING FROM SPACE" BY ISPRS WG I/1, WG I/3, & WG IV/4

Hanover, GERMANY, 29 Sep. - 2 Oct. 1997

CONTACT ADDRESS:

Dr. Karsten Jacobsen (Chair WG I/3) P: +49-511-762-2485/F: 762-2485 E: karsten@ipi.uni-hannover.de Dr. Manfred Schroeder (Chair WG I/1) Prof. G. Konecny (Chair WG IV/4)

CIPA INTERNATIONAL SYMPOSIUM 1997 "PHOTOGRAMMETRY IN ARCHITECTURE **ARCHAEOLOGY AND** URBAN CONSERVATION"

Goteborg, SWEDEN, 1 - 3 October 1997

CONTACT ADDRESS: A. Boberg P: +46-8-790-7347/F: 790-7343 E: abg@geomatics.kth.se

ISPRS WG I/2 & WG II/3 WORKSHOP "FROM PRODUCER TO USER" ON: a) User Requirements of Archiving, Pre-Processing & Dissemination of Satellite Image Data; b) Impact of Spatial Data Handling Technologies in Heterogeneous Environments

Boulder, USA, 7 - 9 October 1997

CONTACT ADDRESS: Camilla Mahlander P: +46-8-790-8633/F: 790-7343 E: millam@geomatics.kth.se Dan Rosenholm (Chair WG I/2) Henrik Osterlaund (Chair WG II/3) INTERNATIONAL SYMPOSIUM ON SPECTRAL **SENSING RESEARCH, ISSSR 1997** "OBSERVATION TO INFORMATION"

San Diego, USA, 13-19 Dec. 1997

CONTACT ADDRESS: P: +1-202-393-1648/F: 628-8498 E: register@isssr.org www.isssr.org



ISPRS HIGHLIGHTS 1996-2000 Content Plan



VOLUME	ISSUE	CONTENT THEME	PAGES ESTIMATION	EDITORIAL	OTHER CONTENT
1996	#1 Oct	Congress Summary	70	LF	C & JM Minutes-Vienna
1997	#1 Jan	92-96 TCP Summaries	25	JT	C Minutes-Gumma, Papers: Iceland, El-Hakim
	#2 Apr	Annual Report-1996	50	LF	
	#3 Jul	1996-2000WG's & ToR *Sustaining Mbr (1/2 p ea.)	10 15	SM	C Minutes-Seattle
	#4 Oct	2 Commissions highlighted		MB	
1998	#1 Jan	Pre-Symposia Plan	8	HR	C & JM Minutes-Natal
	#2 Apr	Annual Report - 1997	50	LF	C Minutes-(India??)
	#3 Jul	*Sustaining Members	15	KB	
	#4 Oct	2 Commissions Highlighted		JT	
1999	#1 Jan	Symposia Summaries	20	SM	C & JM Minutes-Stuttgart
	#2 Apr	Annual Report-1998	50	LF	
	#3 Jul	*Sustaining Members	15	MB	C & JM MinsAmsterdam
	#4 Oct	2 Commissions Highlighted		HR	
2000	#1 Jan	Pre-Congress Plan	4	KB	C Minutes-(TBD)
	#2 Apr	Annual Report-1999	50	LF	
	#3Jul	*Sustaining Members	15	JT	C & JM Minutes-Hungary
		POST CONSG	RESS CONTI	ENT PLAN	
2000	#4 Oct	Congress Summary	70	New President	
2001	#1 Jan	2000-2004 WG's & ToR 1996-2000 TCP Summaries	12 25	New Secretary General	C Minutes

^{*} There will not be a Sustaining Members issue. Instead each Sustaining Member profile will be printed in any issue of the year as selected by the Editor.

Repetitive content items

Header pages = 4 pp.
Council Editorial = 1 pp.
Calendar = 6-7 pp.
Advertisements = 12 pp.
WG Newsletter summaries
News, reports, book reviews

Photographs

Notes:

- a) Annual report includes the Regional Member reports
- b) Limit to one technical paper/review/speech per issue.

C = Council

LF = Lawrence Fritz (ISPRS President)

JT = John Trinder (ISPRS Secretary General)

SM = Shunji Murai (ISPRS 1st Vice-President)

MB = Marcio Barbosa (ISPRS 2nd Vice-President)

HR = Heinz Rüther (ISPRS Treasurer)

KB = Klaas Beek (ISPRS Congress Director)





ISPRS HIGHLIGHTS Advertisement Policy



- No advertisements shall be placed until cleared and approved by Treasurer H. Ruther.
- For every Issue, the list of all advertisements, their type (events or other topics - see Publication Entitlements table below) and the addresses to which the invoices are to be sent shall be submitted by Editor M. Araya to Treasurer H. Ruther 30 days before printing of the Issue.
- The definition of what qualifies for an international or regional event must be pre-approved by Council consensus. Multi-year approvals are limited to a Council term basis.
- The Congress is entitled to receive 4 full page ads free per year.
- Each ISPRS Commission Symposium is entitled to place a total of 5 free full page ads (only one per Issue).
- Each Sustaining Member is entitled to receive a free 1/ 2 page each year to summarize its capabilities.

- Each Regional Member and Ordinary Member is entitled to receive a 1/2 page free each year for promotion of an international event. (Per Council approval as noted above.)
- 8. Each Ordinary Member is entitled to receive 1/4 page free per year for any promotion of their choice.
- Each Working Group is entitled to receive 2 separate (must be in different Issues) free 1/2 page ads per year.
- Scientific Societies shall pay 50% of commercial fee for advertisements. E.g. SPIE, ICA, FIG, etc.
- 11. On an Issue by Issue basis the Secretary General will consider trade off of free ad space (maximum 3 ads per Issue) for payment of all costs incurred (printing and postage) for extra copies of Highlights (in units of 500 copies).
- All other quid pro quo arrangements must be preapproved by Council consensus.
- The advertisement statistics will be maintained and reported semi-annually by the Treasurer.

Submitting	Advertisement or	Free Publication Entitlements (pp./year)		
Group	Publication Fees	Events	OtherToPics	
Ordinary Member	50 % Sustaining Mbr. Rate	1/2 page	1/4 page	
Regional Member	Negotiable with Council	1/2 page	Annual Report	
Sustaining Member	Sustaining Member Rate	1/4 page (3)	1/2 page	
Other Scientific Societies	50 % Non-Members Rate	_	_	
Commercial Organizations	Non-Members Rate	=	_	
Congress	Negotiablewith Council	4 pp.	Annual Report	
Commission	Negotiable with Council	5 pp./Sym (1)	Annual Report	
Working Group	Negotiable with Council	2 x 1/2 page (2)	Annual Report & Newsletter summaries	

(1) 5 pages total per Commission Symposium (not 5 pp. per year); (2) WG's may combine their page allotments to get larger ads for Joint WG events; (3) Free 1/4 page advertisement if received before end of calendar year 1997

ISPR5	ISPRS HIGHLIGHTS ADVERTISEMENT PRICES				ISPR5
# PAGES	CINCLE		G MEMBERS 4 ISSUES	NON-MEMBERS SINGLE 4 ISSUE	
AVAILABLE	PLACEMENT	ISSUE	FULL YEAR	ISSUE	FULL YEAR
1	Back Cover	\$ 1,800	\$ 6,000	\$ 1,980	\$ 6,600
2	Inside Cover	\$ 1,450	\$ 4,850	\$ 1,595	\$ 5,335
2	Last page or Back of Table of Contents	\$ 1,200	\$ 4,000	\$ 1,320	\$ 4,400
n	Inside pages	\$ 950	\$ 3,200	\$ 1,045	\$ 3,520
n	Inside 1/2 pages	\$ 570	\$ 1,920	\$ 625	\$ 2,110
n	Inside 1/4 pages	\$ 335	\$ 1,120	\$ 365	\$ 1,230

Payments should be arranged with ISPRS Treasurer: **Prof. Dr. Heinz Rüther.** Dept. of Surveying & Geodetic Eng., Univ. of Cape Town, Rondebosch 7700, SOUTH AFRICA. Tel: (27) 21-650.3573, Fax: (27) 21-650.3572, Email: Rüther@EngFac.UCT.ac.za

Advertisement spaces in different issues and mailing of material, should be arranged with ISPRS Highlights Editor: **Prof. Mauricio Araya F.** Specifications for Ads: 15.5 x 22.5 cm. total size; 4 positive films (CMYK), emulsion side down; formated onto 150 lpi (please included paper color proof).

INTERNATIONAL INSTITUTE FOR AEROSPACE SURVEY AND EARTH SCIENCES

ITC DEVELOPS AND TRANSFERS KNOWLEDGE ON GEOINFORMATION MANAGEMENT FOR SUSTAINABLE DEVELOPMENT



One of humanity's greatest challenges is to achieve an appropriate balance between the development of natural resources and the maintenance of an optimal natural environment. To meet this challenge, we need information on the earth's surface and subsurface.

At the International Institute for Aerospace Survey and Earth Sciences (ITC), knowledge of geoinformation management is amply available, and continually being developed and extended.

By means of education, research and consulting, we contribute to capacity-building in the developing world. Much attention is given to the transfer of technologies to organizations in developing countries. 'Geoinformation management', 'worldwide' and 'innovative' are our key words. We concentrate on earth observation, the generation of spatial information and on the development of data integration methods. We provide tools that can support the processes of planning and decision making for sustainable development and the alleviation of poverty in developing countries.

ITC, established in 1950, is the largest institute for international education in the Netherlands. More than 12,000 students from over 150 countries have already followed courses at our Institute. ITC's courses are modular in structure to enable a multidisciplinary approach to geoinformatics, land resource surveys, urban surveys and earth resources surveys.


The educational programme offers more than 40 specialization courses, leading to PhD, Professional Master's and MSc degrees and postgraduate and technologist diplomas. The programme is intended primarily for mid-career professionals and scientists from developing countries. The teaching staff at ITC includes international experts in fields such as photogrammetry, cartography, cadastre, computer science, management of geoinformation technology, forestry, urbanization, agriculture, vegetation science, soil science, social sciences, applied geomorphology, engineering geology, geography, geology, geophysics and mineral exploration. The teaching language is English.

ITC carries out interdisciplinary and problem-oriented research that focuses on strengthening organizations involved in survey, management and planning for sustainable development. Special attention is given to the Integrated Land and Water Information System (ILWIS), which is an important remote sensing and GIS software production.

ITC's transfer of knowledge also encompasses advisory services, mainly in developing countries.



P.O. 80X 6, 7500 AA ENSCHEDE, THE NETHERLANDS VISITING ADDRESS: HENGELOSESTRAAT 99 PHONE: +31 (0)53 487 44 44, FAX: +31 (0)53 487 44 00



XVIII
BRAZILIAN CONGRESS
OF CARTOGRAPHY,
AND - SCIENTIFIC
ASSEMBLY OF THE IAG

Rio de Janeiro,
BRAZIL, 3-9 Sep 97

CONTACT ADDRESS:
Prof. Ana Maria Coutinho
Coordinadora, Congreso SBC
Sociedade Brasileira de Cartografia
Tel: +55-21-240-6901, Fax: 262-2823





INTERNATIONAL SYMPOSIUM
"MODERN PROBLEMS OF THE CADASTRE"
Sofia, BULGARIA, 19-20 Nov 97

E-mail: atus@ltid.inpe.br

CONTACT ADDRESS.

Prof. G. Milev
Tel: +359-2-893-379 - Fax: 359-2-879-360
E-mail: Milev@bgearn.acad.bg

ISPRS WG VII/2 & ISRS - WORKSHOP ON "APPLICATION OF REMOTE SENSING AND GIS FOR SUSTAINABLE DEVELOPMENT"

Hyderabad, INDIA, 24-25 Nov 97

CONTACT ADDRESS

National Remote Sensing Agency Tel: +91-040-278-360 - Fax: +91-040-277-210 E-mail: dpr@nrsa-hyd.globemail.com


"INTERNATIONAL COOPERATION AND TECHNOLOGY TRANSFER".
ISPRS WG VI/3. MEETING



Bahía Blanca, ARGENTINA, 27-31 Oct. 1997

CONTACT ADDRESS:

Prof. Luigi Mussio (Chair WG VI/3)
Tel: +39-2-2399-6501 - Fax: + 39-2-2399-6530, E-mail: luigi@ipmtf2.topo.polimi.it





LATINAMERICAN SOCIETY FOR REMOTE SENSING AND SPATIAL INFORMATION SYSTEMS (SELPER)

SELPER WISHES THE BEST SUCCESS TO THE SPANISH SOCIETY FOR REMOTE SENSING (AET).

For General Information. **Submission of Papers** and Advertisements please contact:

> **AET Journal** Editor-in-Chief:

Prof. J.L. Labrandero Sanz

Consejo Superior de Investigaciones Científicas Pinar, 25 28006 Madrid SPAIN Tel.: + 91-411.1098

Fax: +91-562.5567

III EUROLATINAMERICAN SPACE JOURNEYS

Mexico D.F., MEXICO, 10-14 November 1997

CONTACT ADDRESS:

Exequiel Chavez A.

(Comisión Federal de Telecomunicaciones, México) Fax: +52-5-613.6284, E-mail: jroch@cicese.mx Karl Bergquist

(European Space Agency, ESA) Tel: +33.1-5369.7654, Fax: +33.1-5369.7560


INTERNATIONAL SEMINAR ON SATELLITE **IMAGE DIGITAL PROCESING APPLIED** TO CARTOGRAPHY

(IGN / SPAIN, IPGH / PIGH, INEGI / MEXICO)

Aguascalientes, AGS, MEXICO, 30 Jun. - 11 Jul. '97

CONTACT ADDRESS

Maria Elena Flores M. (INEGI) Instituto Nacional de Estadística, Geografía e Informática F: +52-49-181280, P: +52-49-186237 E: mflores@cap.inegi.gob.mx



Dr. NIK NASRUDDIN MAHMOOD,
Director, Malaysian Center for Remote Sensing (MACRES),
Letter Box 208, Lot CB100,
City Square Centre, Jalan Tun Razak,
50400 Kuala Lumpur, MALAYSIA
Fax: 60-3-264.5646
E-mail:dmacres@po.jaring.my

Prof. Dr. SHUNJI MURAI (Japan)
Chair Professor, Space Technology Application and Research, STAR Program, Asian Institute of Technology. P.O.Box 4, Klong Luang, Pathumthani 12120, THAILAND.
Tel: +66-2-524.5599, Fax: +66-2-524.6147
E-mail: chiwa@shunji.iis.u-tokyo.ac.jp



JAPANESE ASSOCIATION OF SURVEYORS (JAS)

禦日本測量協会



HEAD OFFICE: 1-3-4 KOISHIKAWA, BUNKYO-KU, TOKYO 112, JAPAN - TEL: +81-3-3815-5751 - FAX:+8 1-3-3816-6870

- WHAT IS JAS?: Japanese Association of surveyors (JAS), founded in 1951 is a non-profit organization to devote to the advancement of surveying technologies and the promotion of education and training in geoinformatics.
- JAS MEMBERSHIP: As of April 1st, 1997, JAS has 10,298 Ordinary Members, 1,732 Student Members and 3,146 Sustaining Members.
- ORGANIZATION: The Council Members are as follows: President: Dr. Naomi FUJITA Vice President: Prof. Dr. Ichiro NAKAGAWA

Secretary General: Dr. Hiroyuki TAKEDA

- . MAIN ACTIVITIES: The main activities of JAS are as follows.
 - a. GENERAL CONFERENCE: All ordinary members are eligible to attend annual General Conference for final decision and approval.
 - b. PUBLICATIONS: Monthly journal, namely "SOKURYO" (in Japanese) with 170 pages is distributed to all members (about 16,000 copies). Editor in Chief is Prof. Dr. Shunji Murai.

Many technical books have been published and usually 2 or 3 books are to be published every year. Most recent published book was "GIS Work Book" written by Dr. Shunji Murai in English and also Japanese.

c.ANNUAL CONVENTION: Annual Convention is held once a year around the end of June for 3 days. Symposia, poster sessions and commercial exhibitions with about 60 exhibitors are organized. Total participants and visitors are about 17,000 every year.

d.SHORT COURSES TRAINING: More than 60 courses on geodetic surveying, GPS, photogrammetry, digital mapping, engineering survey, are implemented, totalizing 200 days in a year.

e.CONSULTING: Consulting services are offered to JAS members and public sectors concerning advanced and conventional mapping and surveying technologies and projects.

f. CALIBRATION TEST OF SURVEY INSTRUMENTS: All survey instruments used for public surveying projects should be tested and approved by JAS.


 CONTACT PERSON: Further information is available from Dr. Hiroyuki TAKEDA, Secretary General, JAS.




TECHNICAL BOOKS & TRAINING COURSES



THE MONTHLY JOURNAL OF SURVEY (JAS)



TECHNICAL BOOKS & TRAINING COURSES





VIII SIMPOSIO LATINOAMERICANO DE PERCEPCION REMOTA



VIII LATIN AMERICAN SYMPOSIUM ON REMOTE SENSING

XVII REUNION PLENARIA SELPER / XVII SELPER PLENARY MEETING

MERIDA - VENEZUELA

2 - 7 DE NOVIEMBRE DE 1997 / 2 - 7 NOVEMBER 1997








INTERNATIONAL











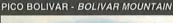


Raytheon





LAGUNA NEGRA - BLACK LAGOON









CONTACT ADDRESS: COMITE ORGANIZADOR SELPER - VENEZUELA Apartado Postal 40200 / 1040 - A, Caracas, Venezuela. Tel: (58.2) 943.2122 Fax: (58.2) 943.1011. E-Mail: fii@conicit.ve





Amsterdam THE NETHERLANDS 14-26 July 2000 XIX ISPRS CONGRESS "GEO-INFORMATION FOR ALL"





ISPRS T.C. VI SYMPOSIUM "Education and Communication"




Budapest HUNGARY 1-4 Sept. '98

ISPRS T.C. VII SYMPOSIUM "Resource and **Environmental Monitoring**"



Stuttgart GERMANY 7-10 Sept. '98

ISPRS T.C. IV SYMPOSIUM "Mapping and Geographics Information Systems"









Bangalore 23-27 Feb. '98

ISPRS T.C. I SYMPOSIUM "Sensors, Platforms and Imagery"



Hakodate 2-5 Jun. '98

ISPRS T.C. V SYMPOSIUM 'Close-Range Techniques and Machine Vision"





ISPRS T.C. III SYMPOSIUM "Theory and Algorithms"

Columbus

U.S.A.




Cambridge 13-17 Jul. '98 T.C. II SYMPOSIUM "Systems for Data Processing Analysing and Representation



EVENTS 1996 - 2000



JAPAN



Lockheed Martin Management & Data Systems Providing Total Solutions for Remote Sensing and Geospatial Information Systems

http://www.lmco.com

LOCKHEED MARTIN

MissionSuccess

